Thames Tideway Tunnel Thames Water Utilities Limited

Application for Development Consent

Application Reference Number: WWO10001

Book of Plans

Doc Ref: 2.27
Abbey Mills Pumping Station

APFP Regulations 2009: Regulation **5(2)(k), (o)**

Hard copy available in

Box **62** Folder **C** January 2013





This page is intentionally left blank

Application for Development Consent: Book of Plans

Box	Volume	Section	Location	Drawing type or site location
	1	1	Project-wide drawings	Works plan and sections
		2	Project-wide drawings	Land acquisition plans
		3	Project-wide drawings	Land plans
		4	Project-wide drawings	Crown and special category land plans
		5	Site drawings	Acton Storm Tanks
	2	6	Site drawings	Hammersmith Pumping Station
		7	Site drawings	Barn Elms
61		8	Site drawings	Putney Embankment Foreshore
		9	Site drawings	Carnwath Road Riverside
	3	10	Site drawings	Dormay Street
		11	Site drawings	King George's Park
		12	Site drawings	Falconbrook Pumping Station
		13	Site drawings	Cremorne Wharf Depot
		14	Site drawings	Chelsea Embankment Foreshore
		15	Site drawings	Kirtling Street
	4	16	Site drawings	Heathwall Pumping Station
		17	Site drawings	Albert Embankment Foreshore
		18	Site drawings	Victoria Embankment Foreshore
		19	Site drawings	Blackfriars Bridge Foreshore
		20	Site drawings	Shad Thames Pumping Station
	5	21	Site drawings	Chambers Wharf
62		22	Site drawings	Earl Pumping Station
		23	Site drawings	Deptford Church Street
		24	Site drawings	Greenwich Pumping Station
	6	25	Site drawings	King Edward Memorial Park Foreshore
		26	Site drawings	Bekesbourne Street
		27	Site drawings	Abbey Mils Pumping Station
		28	Site drawings	Beckton Sewage Treatment Works.
		29	Project-wide drawings	Ventilation columns

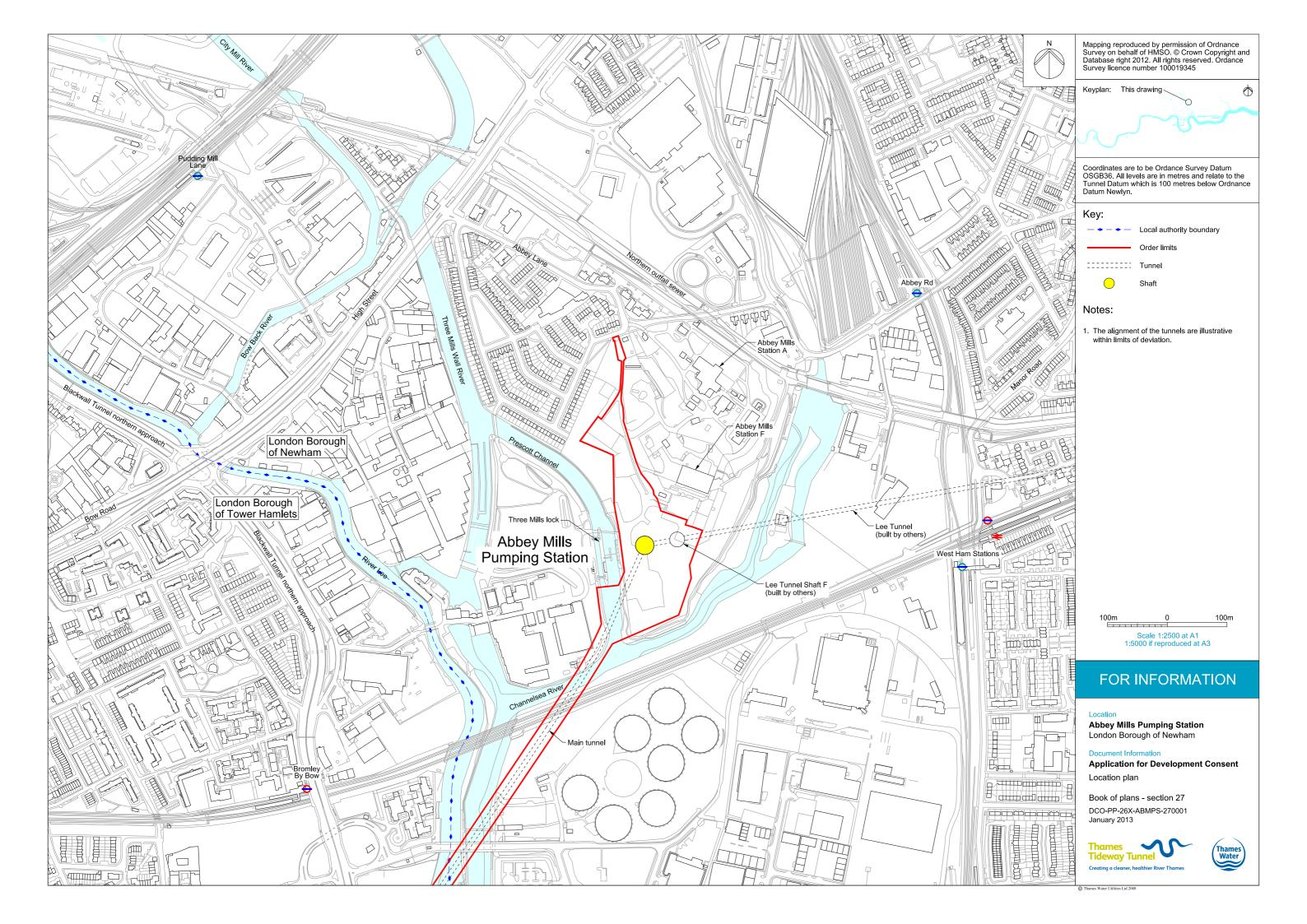
List of Volumes

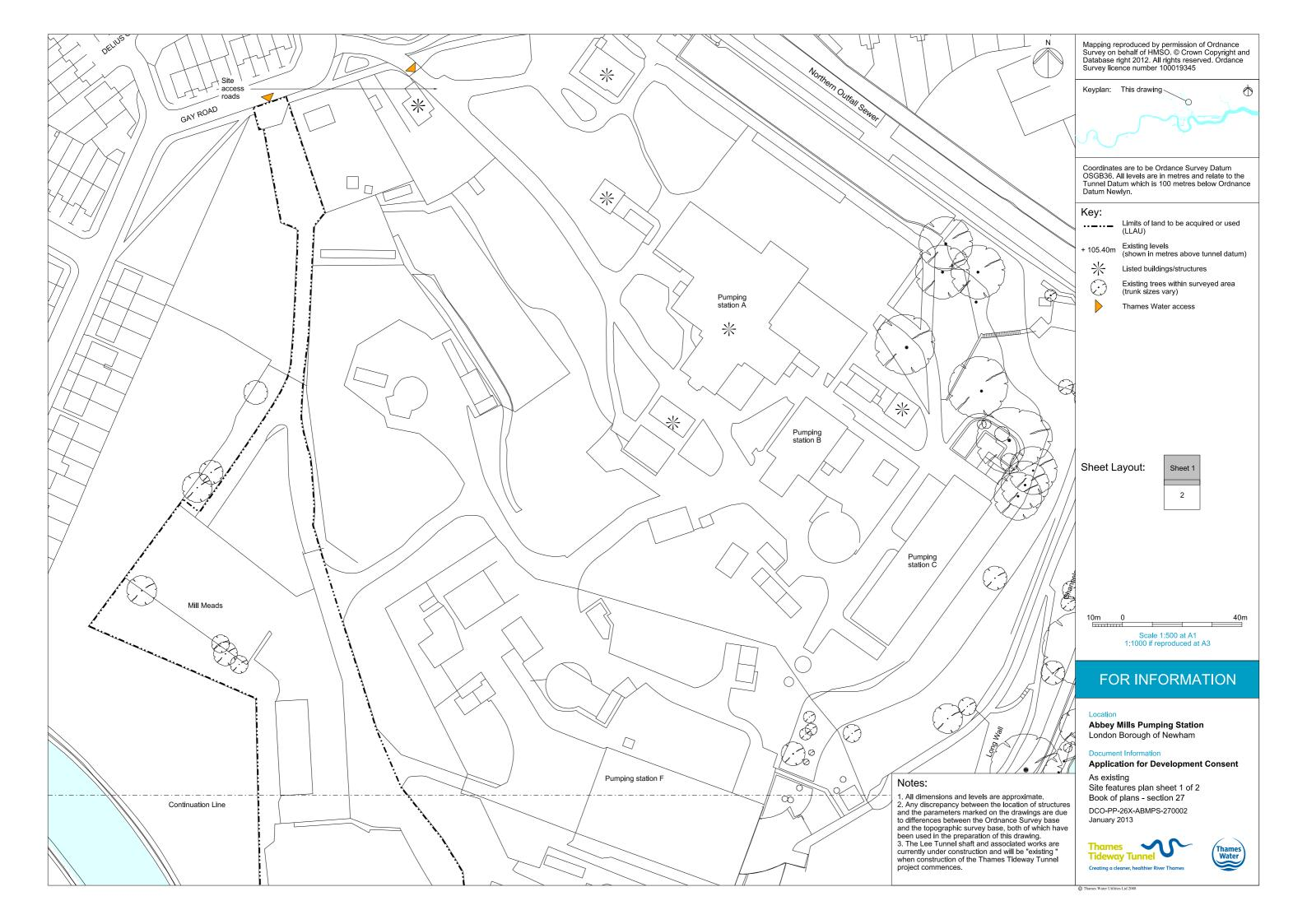
This volume is Volume 6

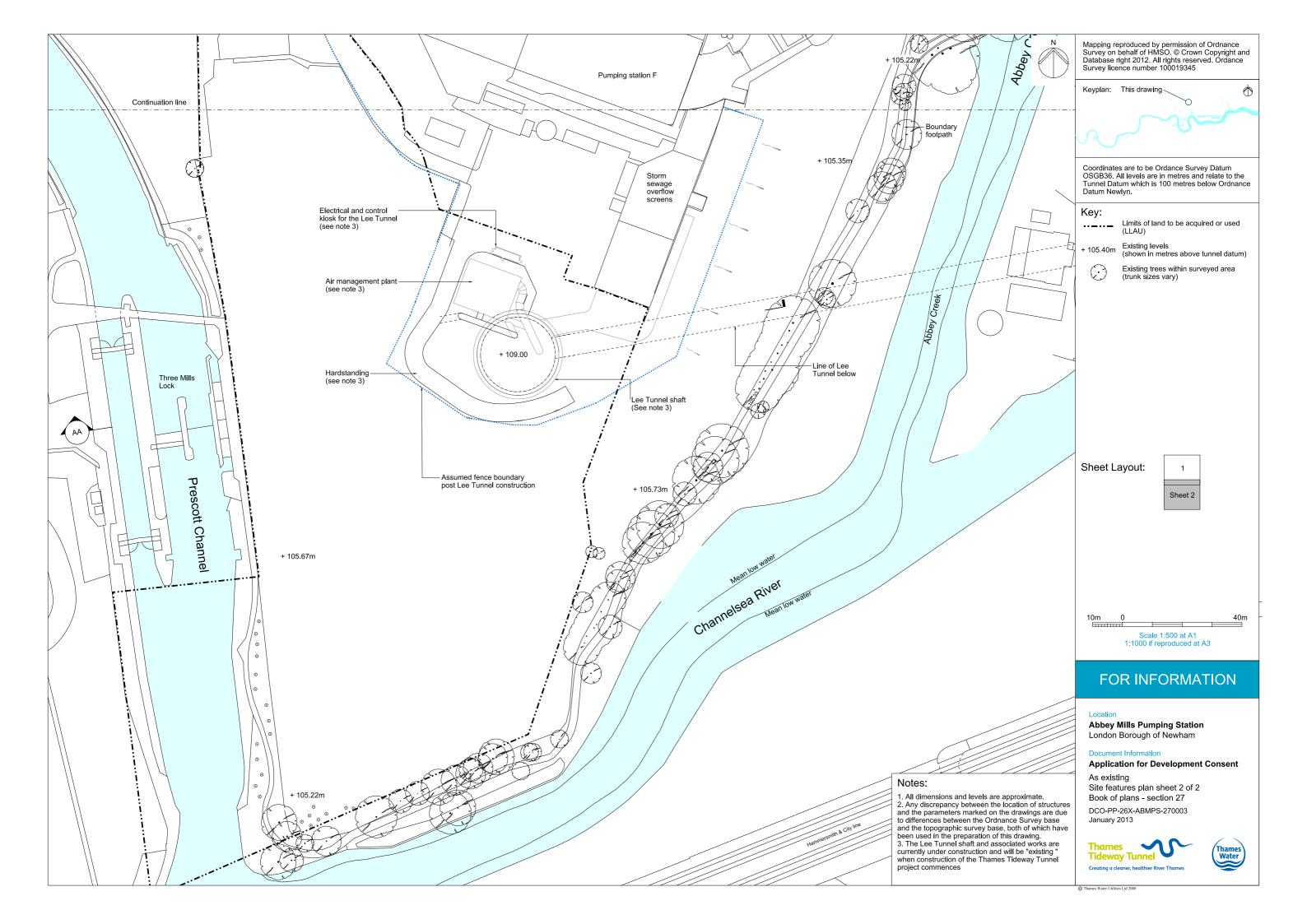


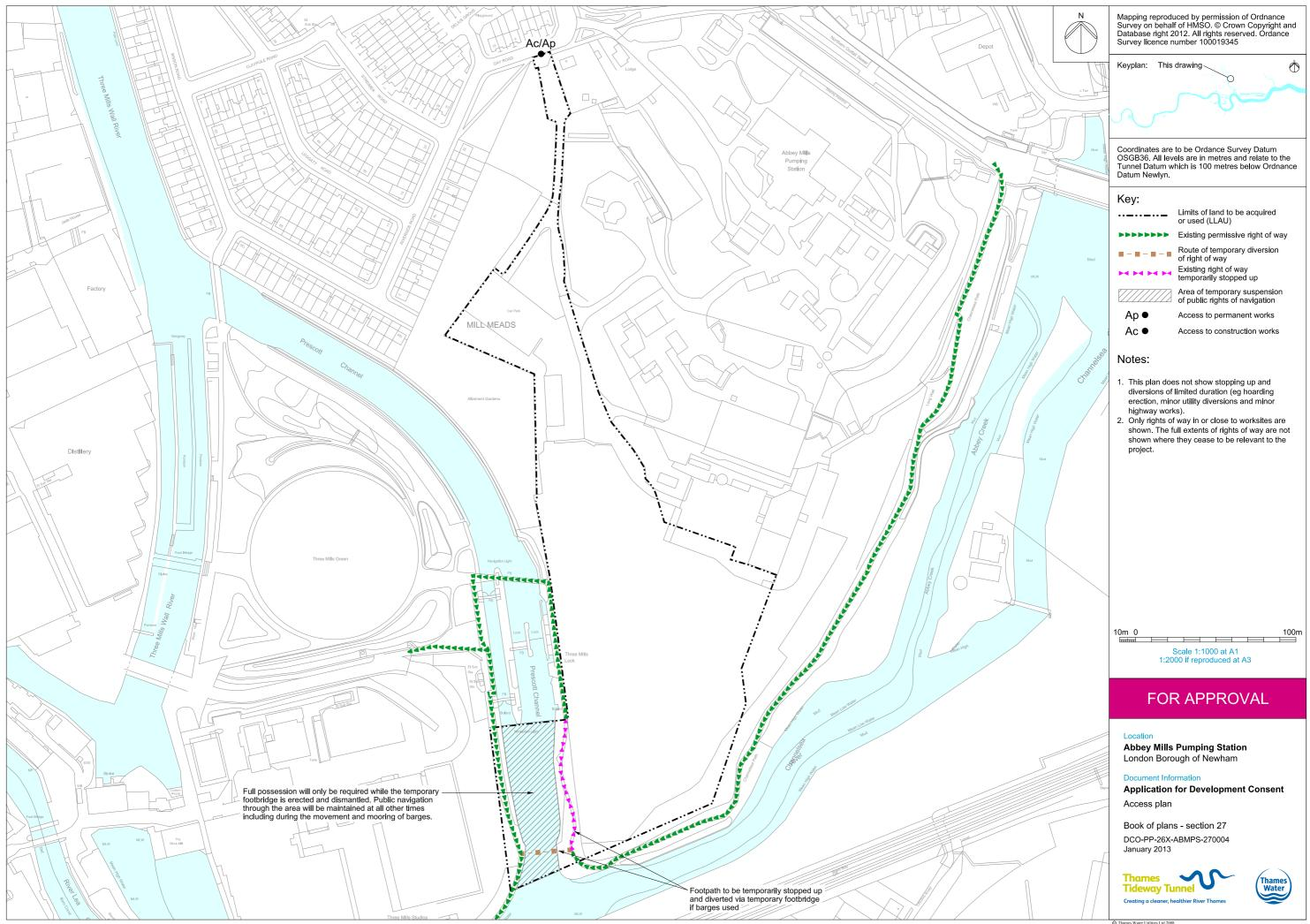
Drawing Title	Sheet No.	Drawing number				
Section 27: Abbey Mills Pumping Station						
Location plan		DCO-PP-26X-ABMPS-270001				
As existing site features plan	1 of 2	DCO-PP-26X-ABMPS-270002				
As existing site features plan	2 of 2	DCO-PP-26X-ABMPS-270003				
Access plan		DCO-PP-26X-ABMPS-270004				
Site works parameter plan		DCO-PP-26X-ABMPS-270005				
Site works parameter key plan		DCO-PP-26X-ABMPS-270006				
Permanent works layout		DCO-PP-26X-ABMPS-270007				
Proposed site features plan		DCO-PP-26X-ABMPS-270008				
Section AA		DCO-PP-26X-ABMPS-270009				
As existing and proposed south elevation		DCO-PP-26X-ABMPS-270010				
As existing and proposed west elevation		DCO-PP-26X-ABMPS-270011				
Construction phases - phase 1 Site setup and shaft construction		DCO-PP-26X-ABMPS-270012				
Construction phases - phase 2 Other structures and secondary lining		DCO-PP-26X-ABMPS-270013				
Highway layout during construction (Area 1)*		DCO-PP-26X-ABMPS-270021				
Highway layout during construction (Area 2)*		DCO-PP-26X-ABMPS-270022				
Permanent highway layout - Area 1 work*		DCO-PP-26X-ABMPS-270023				
Permanent highway layout - Area 2 work*		DCO-PP-26X-ABMPS-270024				

* Schedules of associated highway works are located in the Transport Assessment

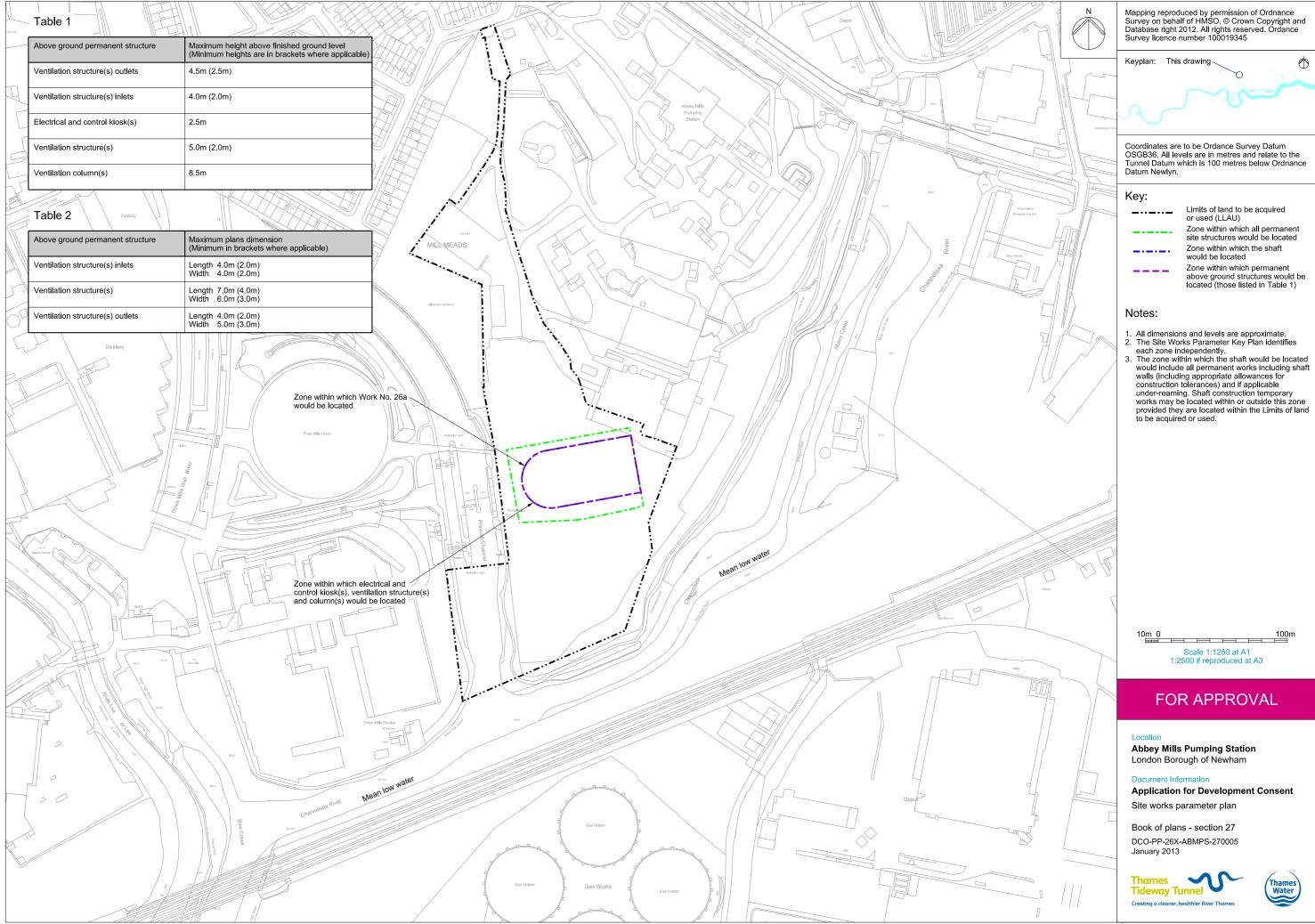






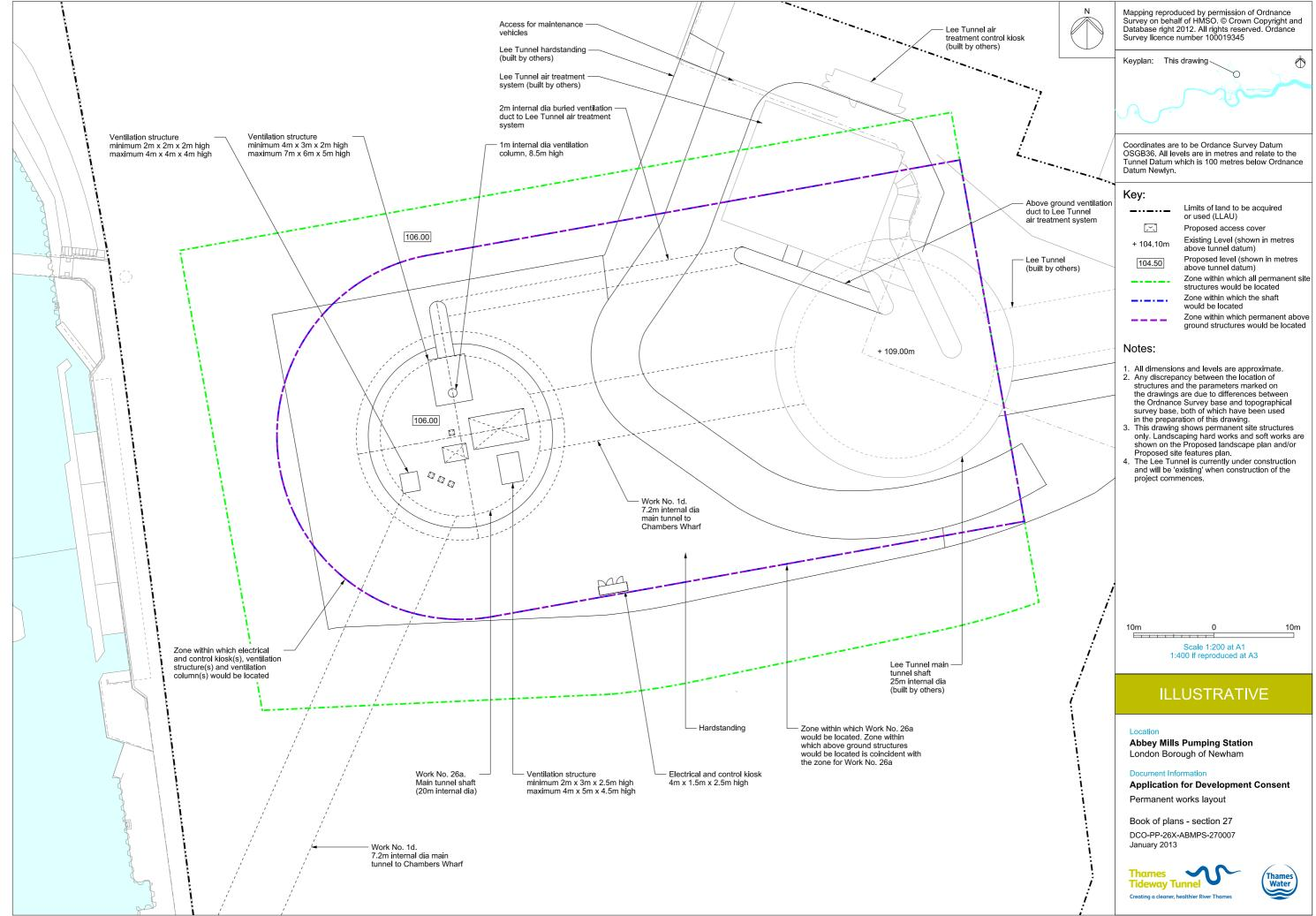


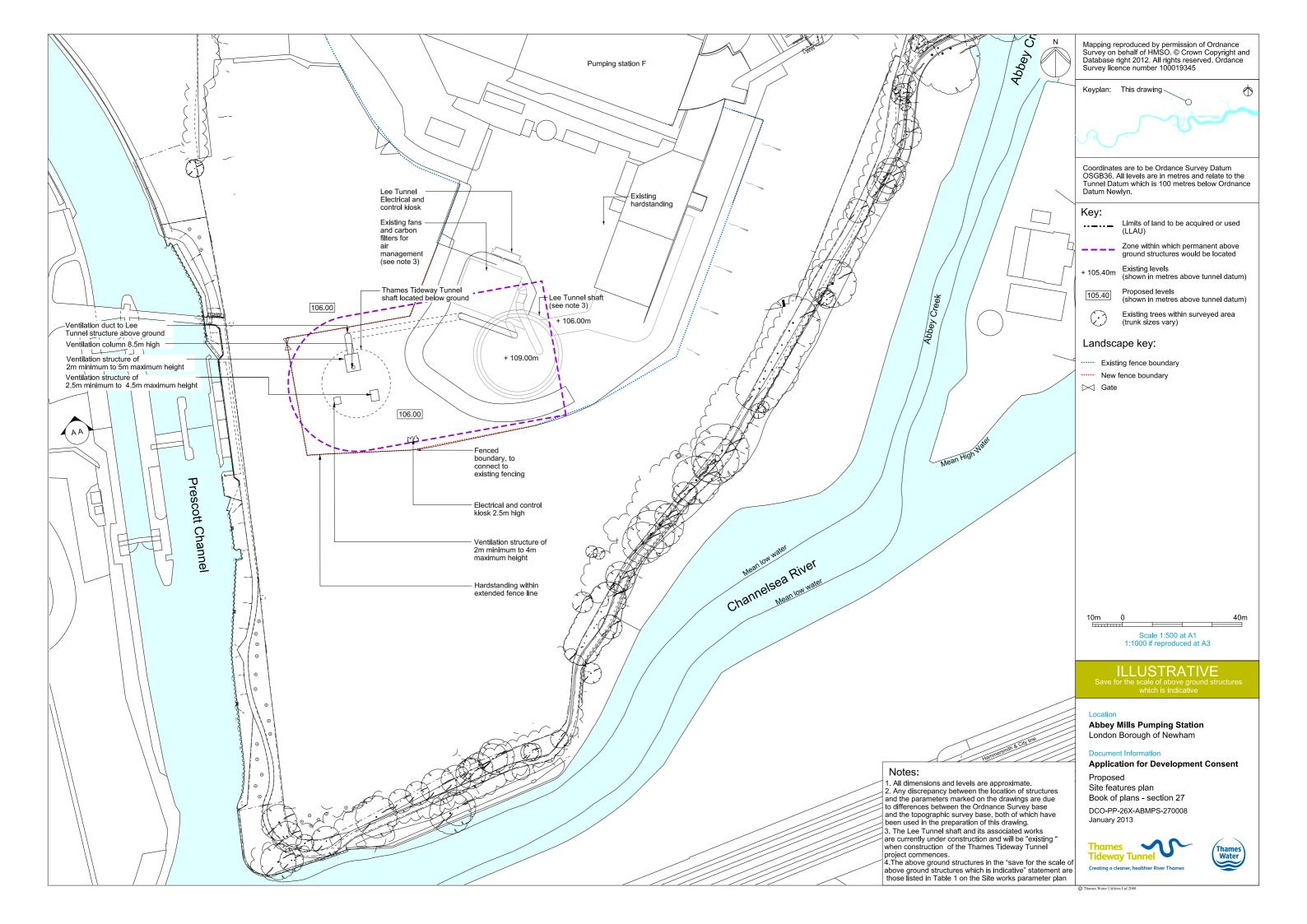
Thames Water Utilities Ltd 2008

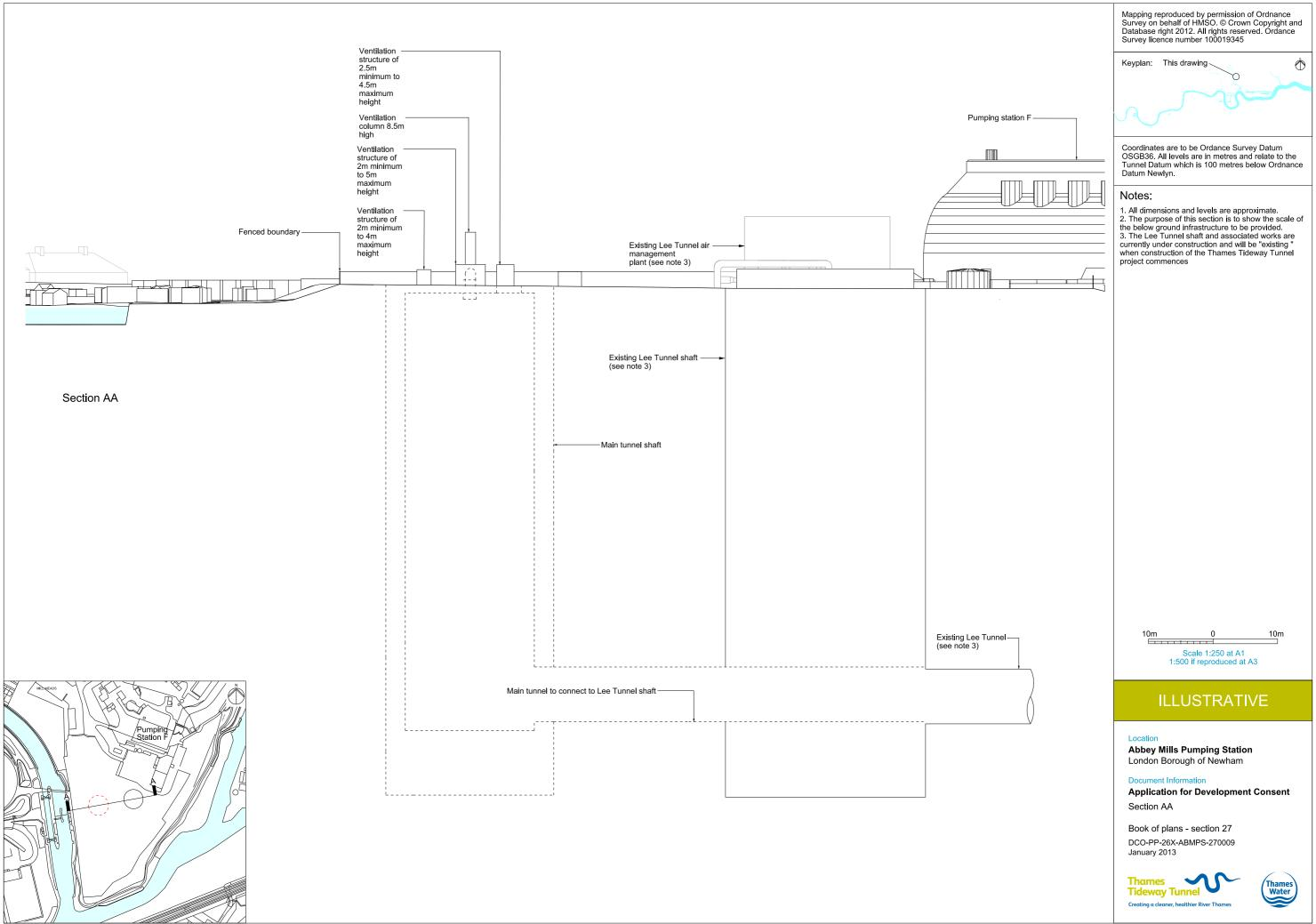


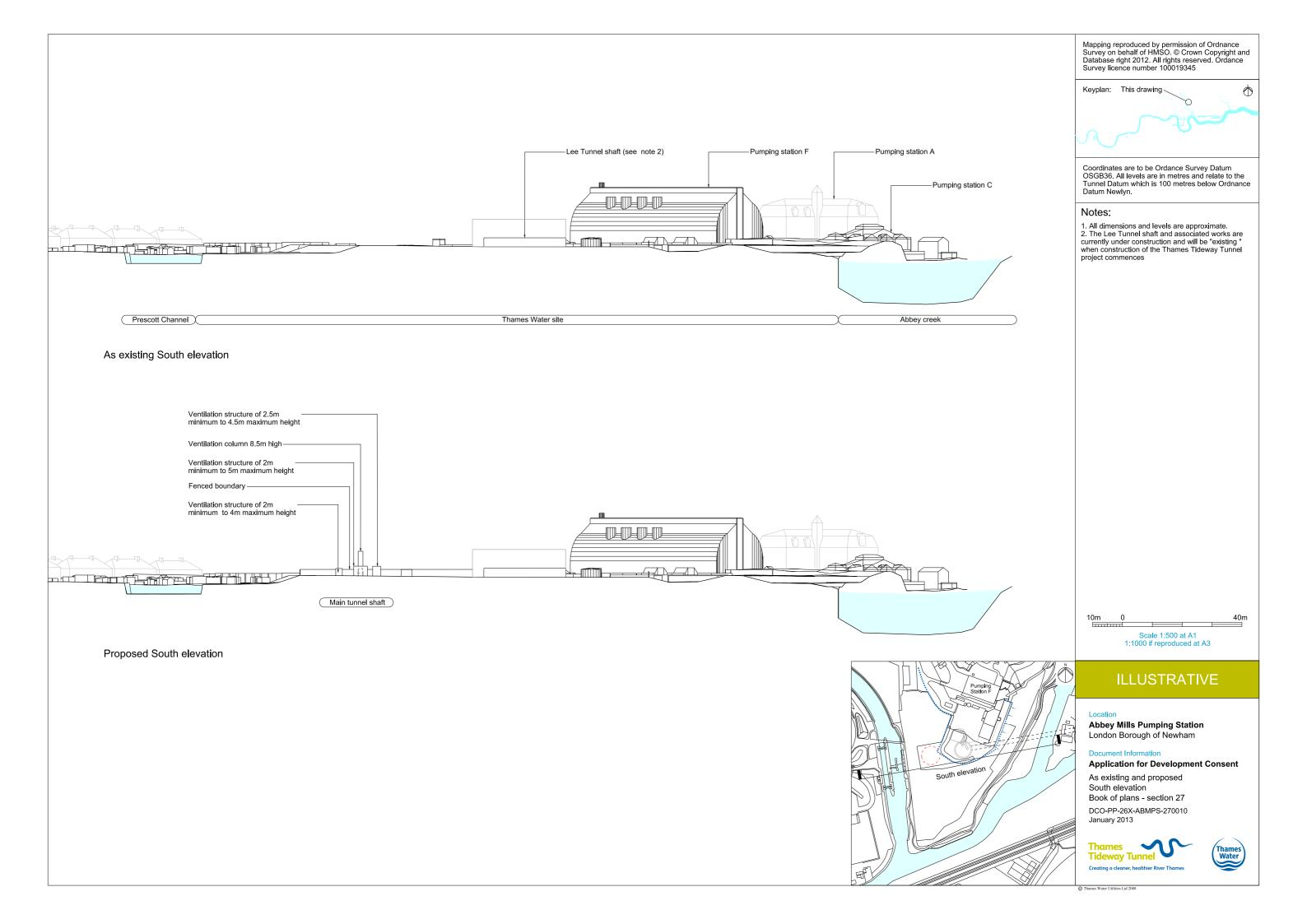
C Thames Water Utilities Ltd 2008

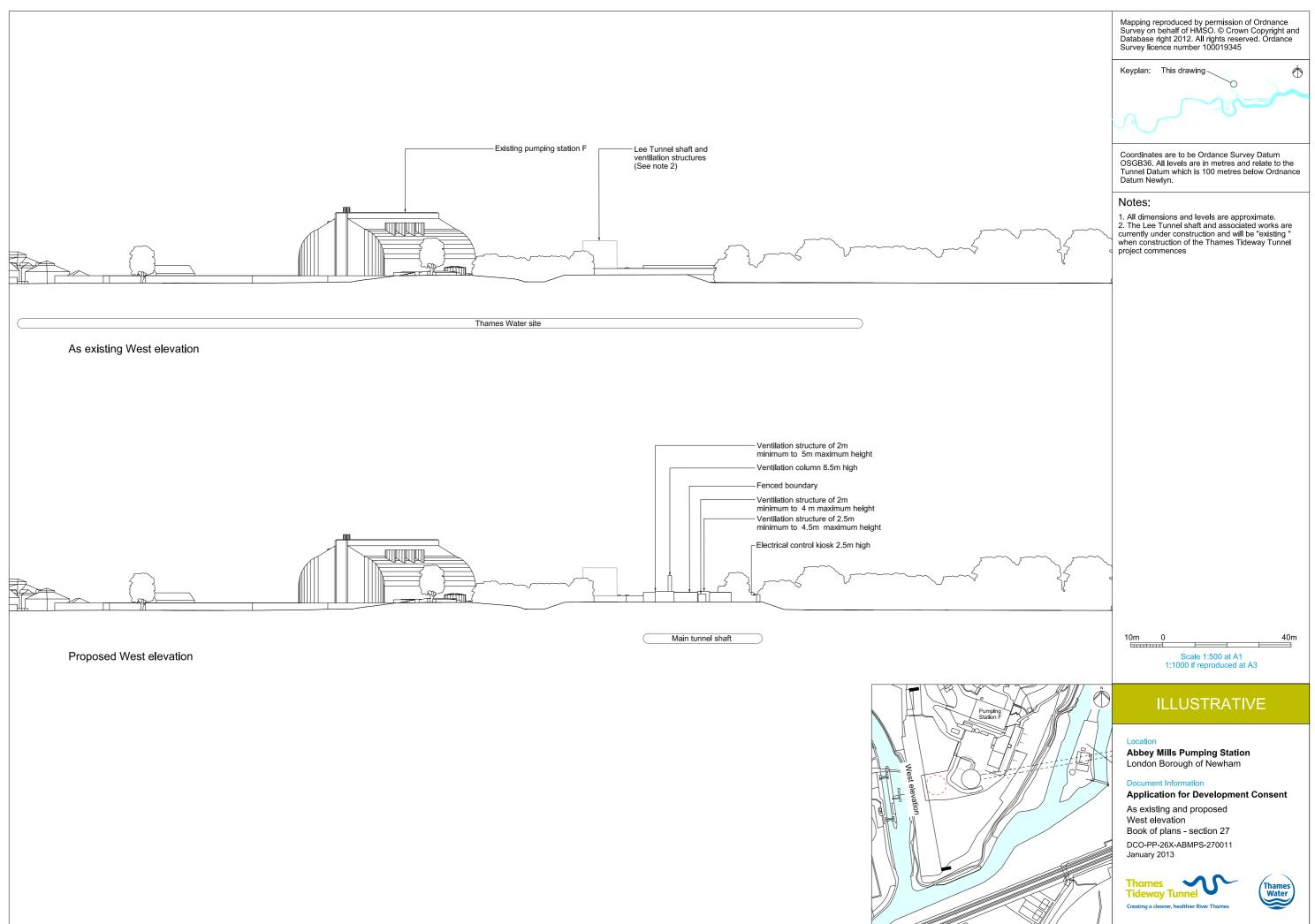




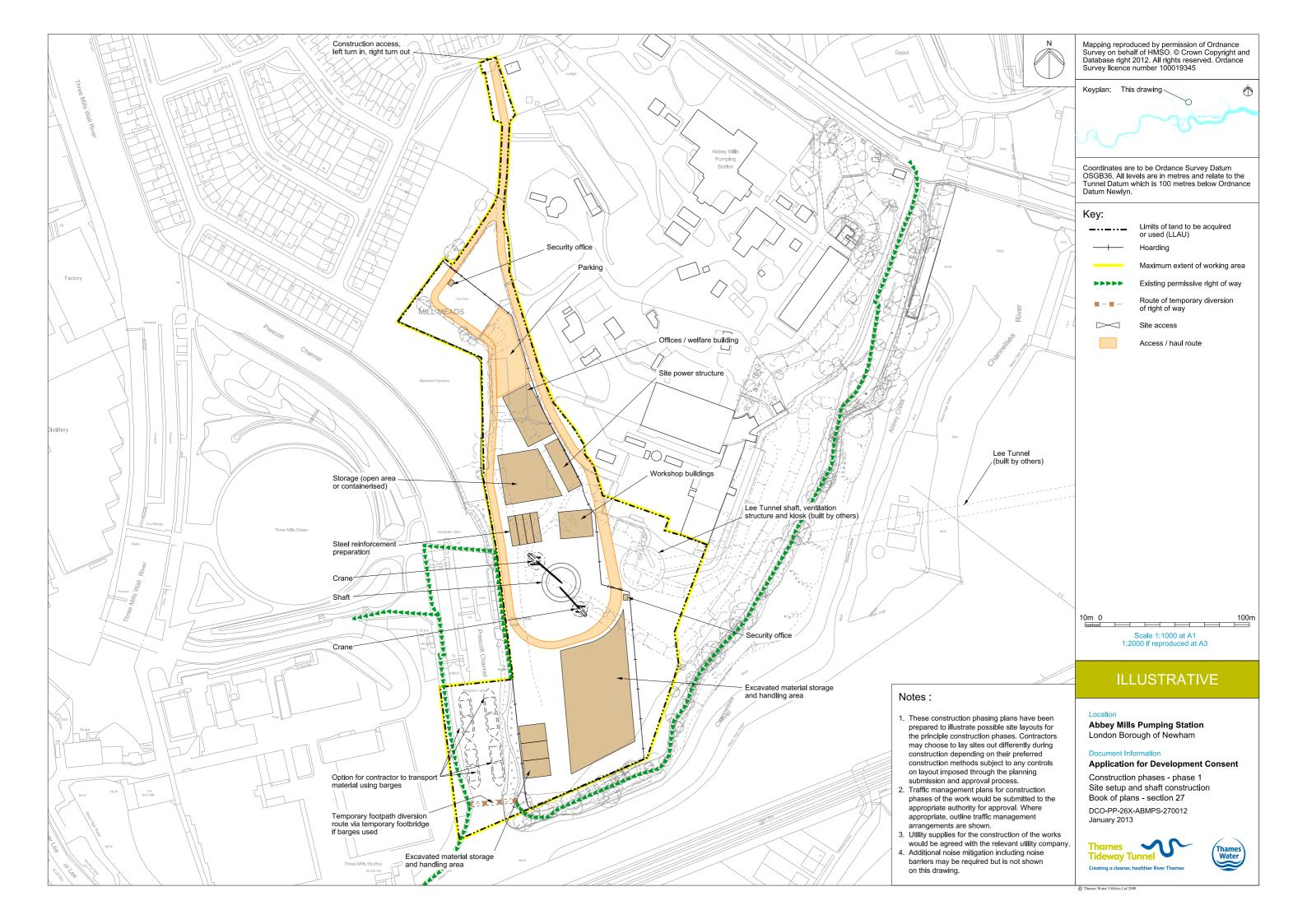


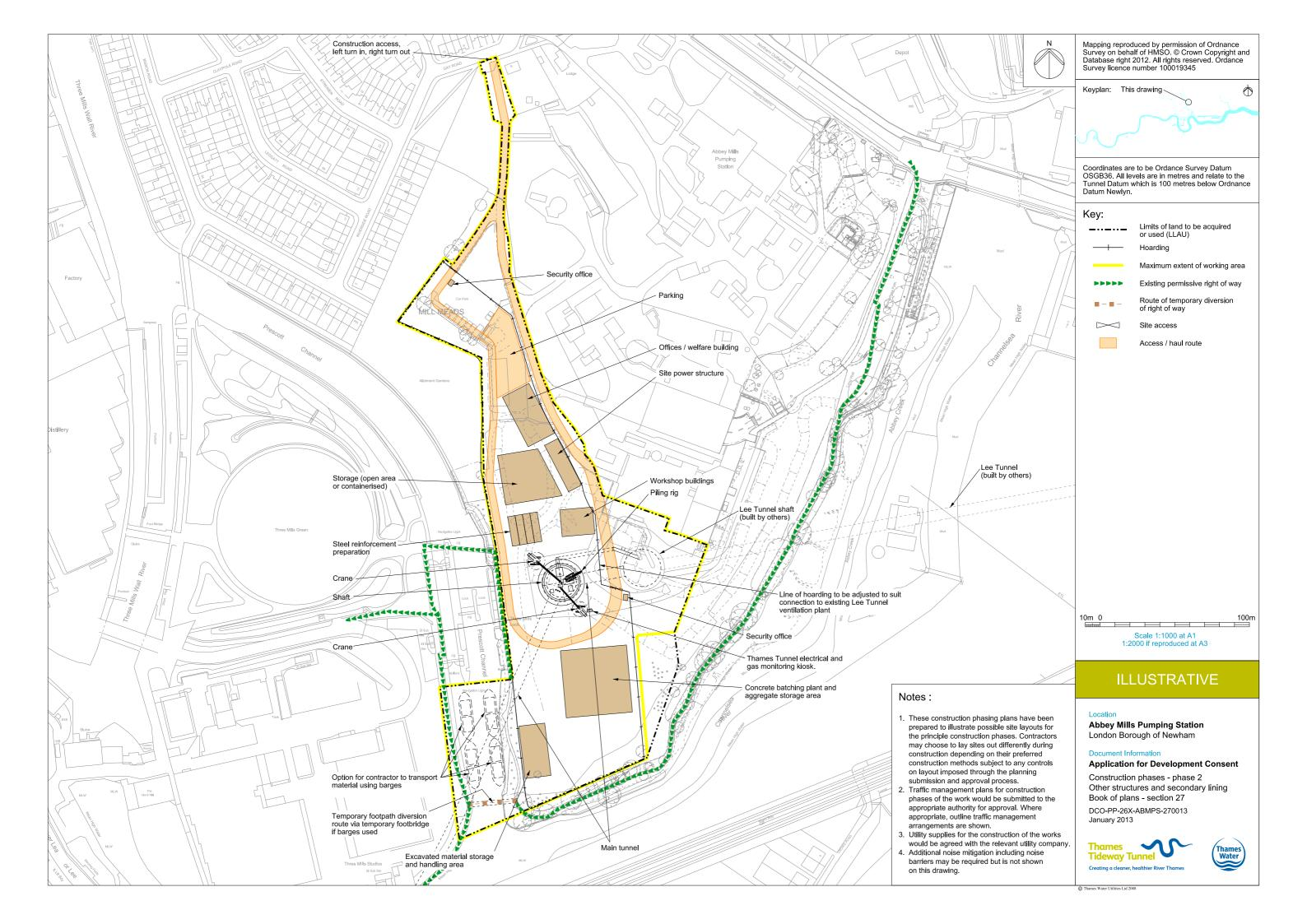


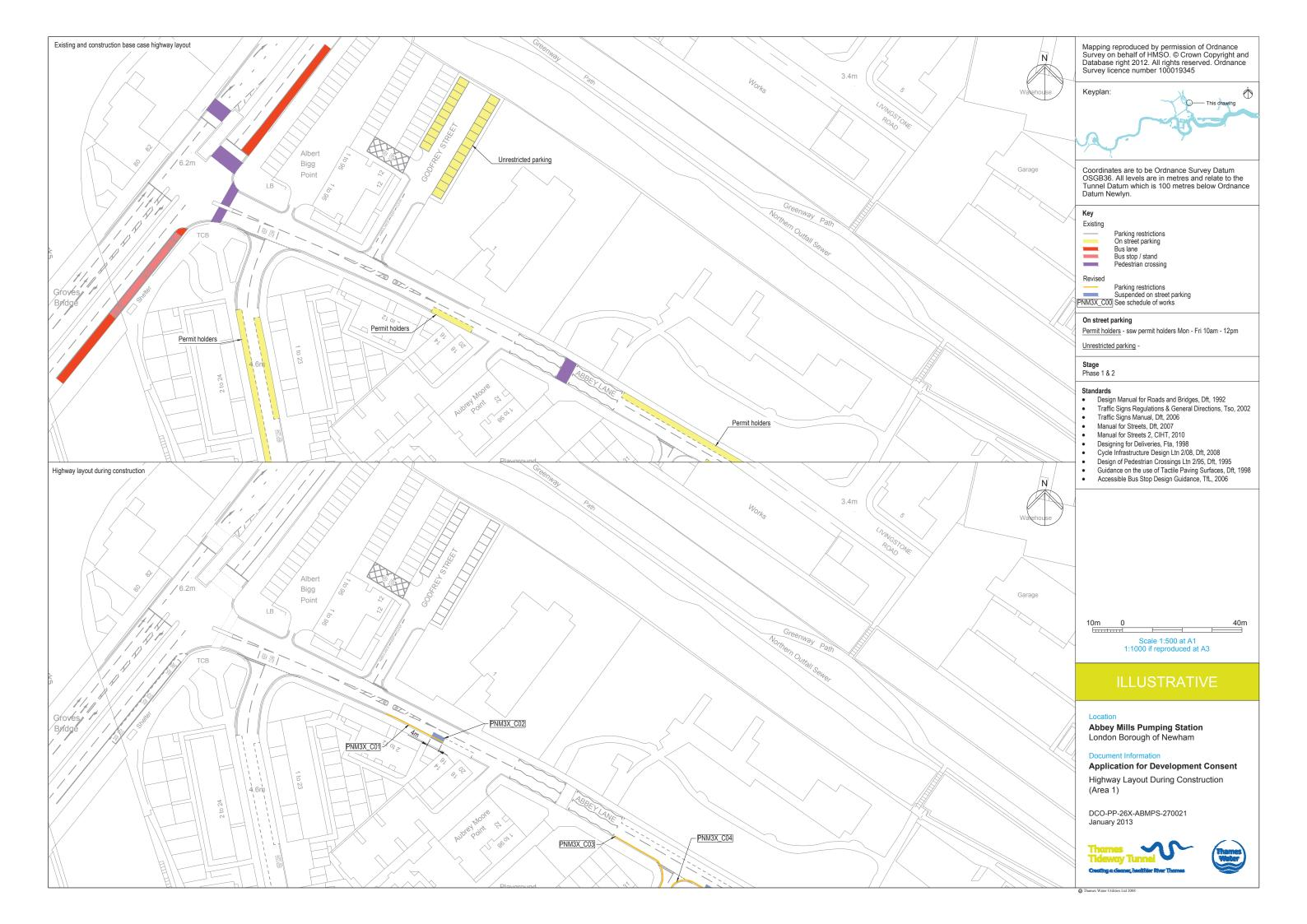


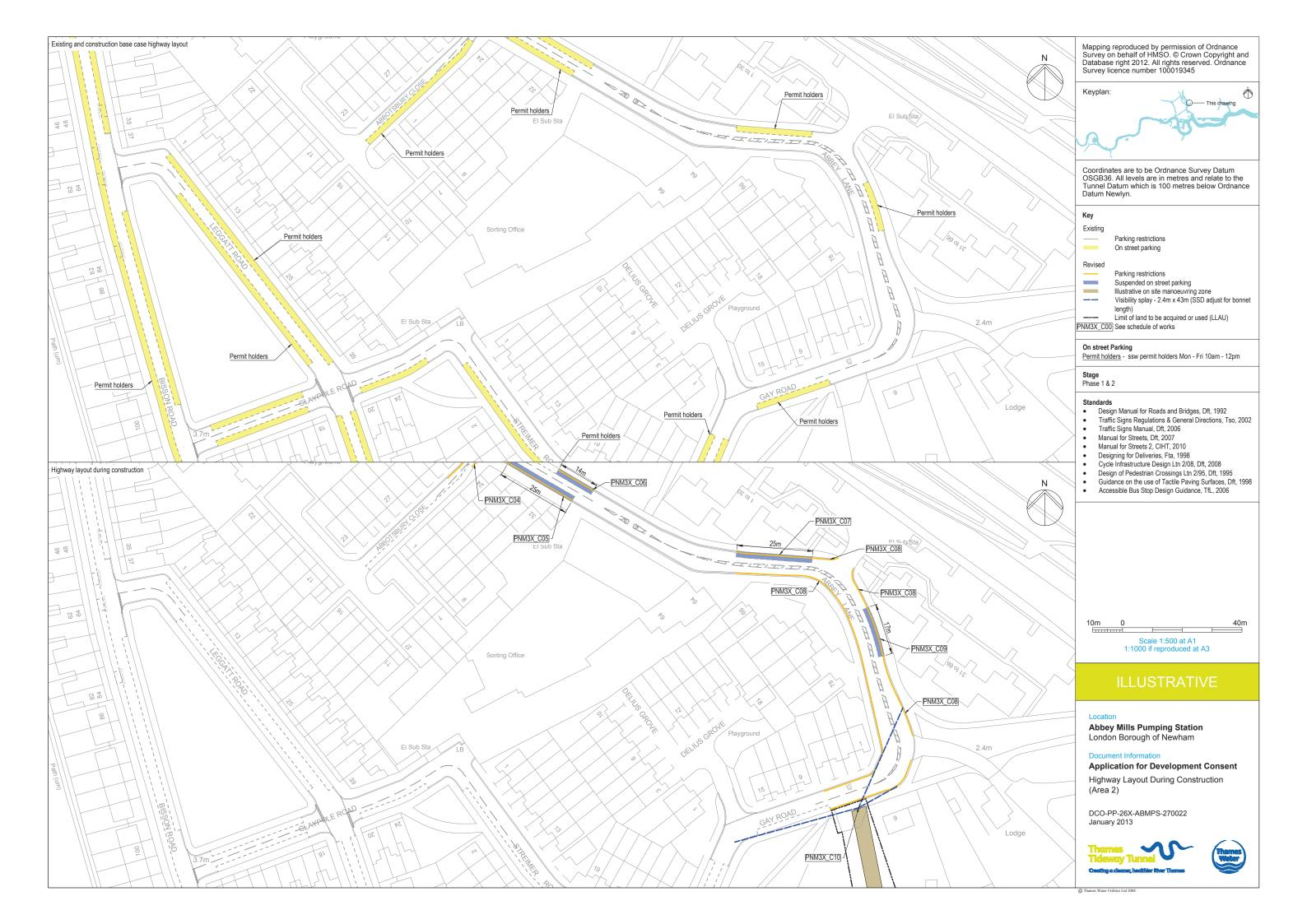


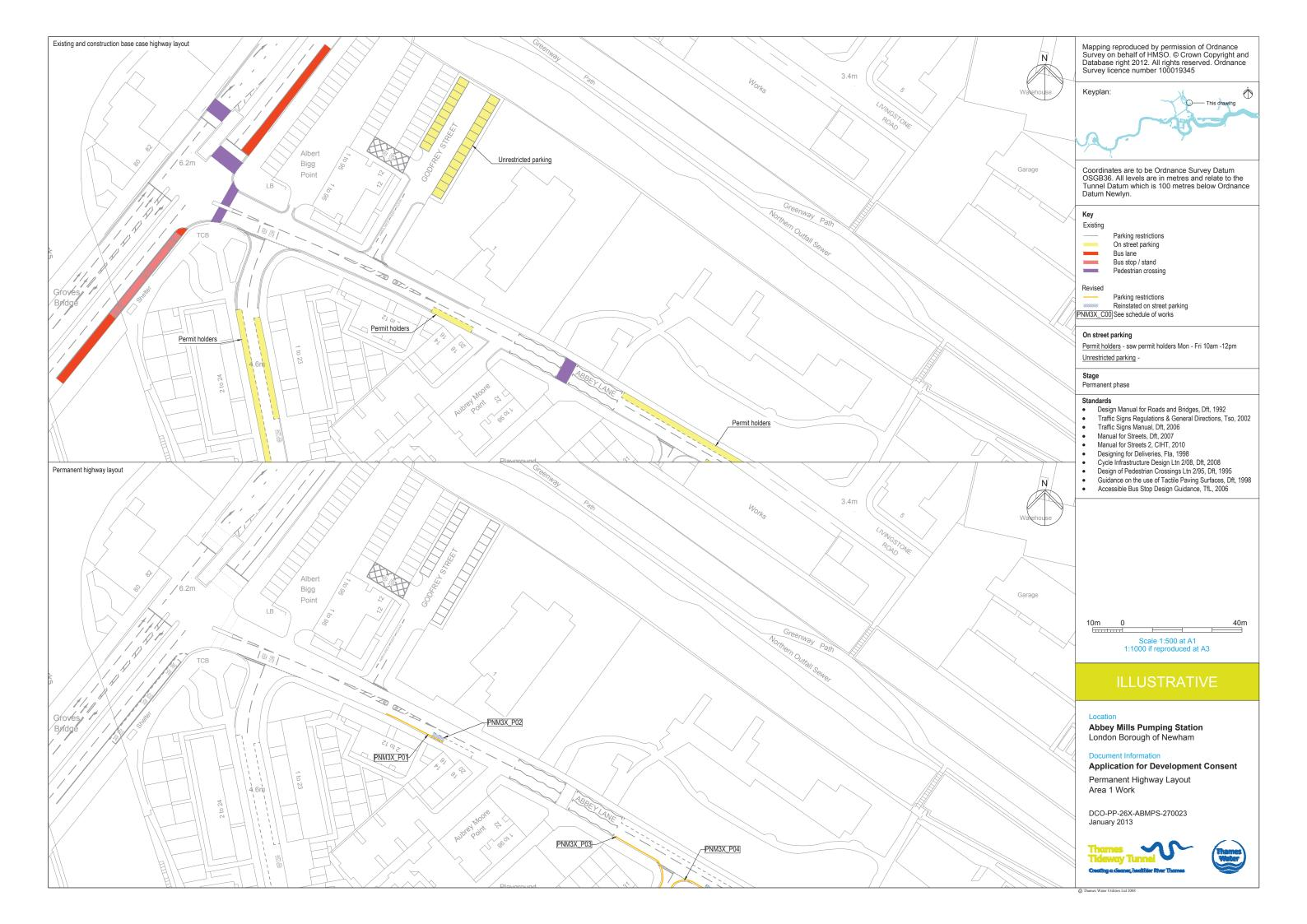
C Thames Water Utilities Ltd 2008

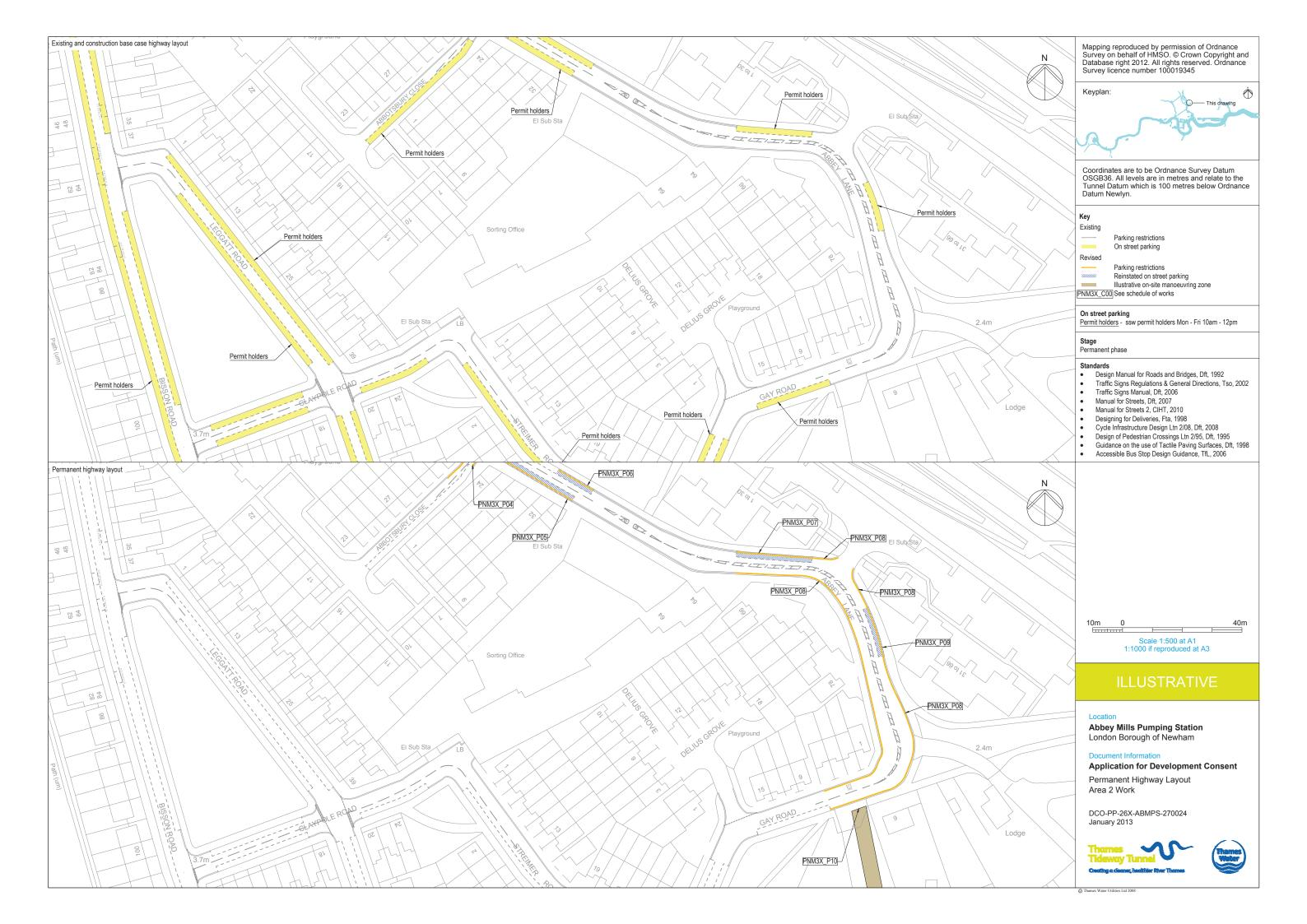












Copyright notice

Copyright © Thames Water Utilities Limited January 2013. All rights reserved.

Any plans, drawings, designs and materials (materials) submitted by Thames Water Utilities Limited (Thames Water) as part of this application for Development Consent to the Planning Inspectorate are protected by copyright. You may only use this material (including making copies of it) in order to (a) inspect those plans, drawings, designs and materials at a more convenient time or place; or (b) to facilitate the exercise of a right to participate in the pre-examination or examination stages of the application which is available under the Planning Act 2008 and related regulations. Use for any other purpose is prohibited and further copies must not be made without the prior written consent of Thames Water.

Thames Water Utilities Limited

Clearwater Court, Vastern Road, Reading RG1 8DB

The Thames Water logo and Thames Tideway Tunnel logo are © Thames Water Utilities Limited. All rights reserved.

DCO-DT-000-ZZZZZ-022700

