# **Thames Tideway Tunnel** Thames Water Utilities Limited

## **Application for Development Consent**

Application Reference Number: WWO10001

# **Book of Plans**


Doc Ref: **2.22** 

## **Earl Pumping Station**

APFP Regulations 2009: Regulation **5(2)(k), (o)** 







## **Application for Development Consent: Book of Plans**

### **List of Volumes**

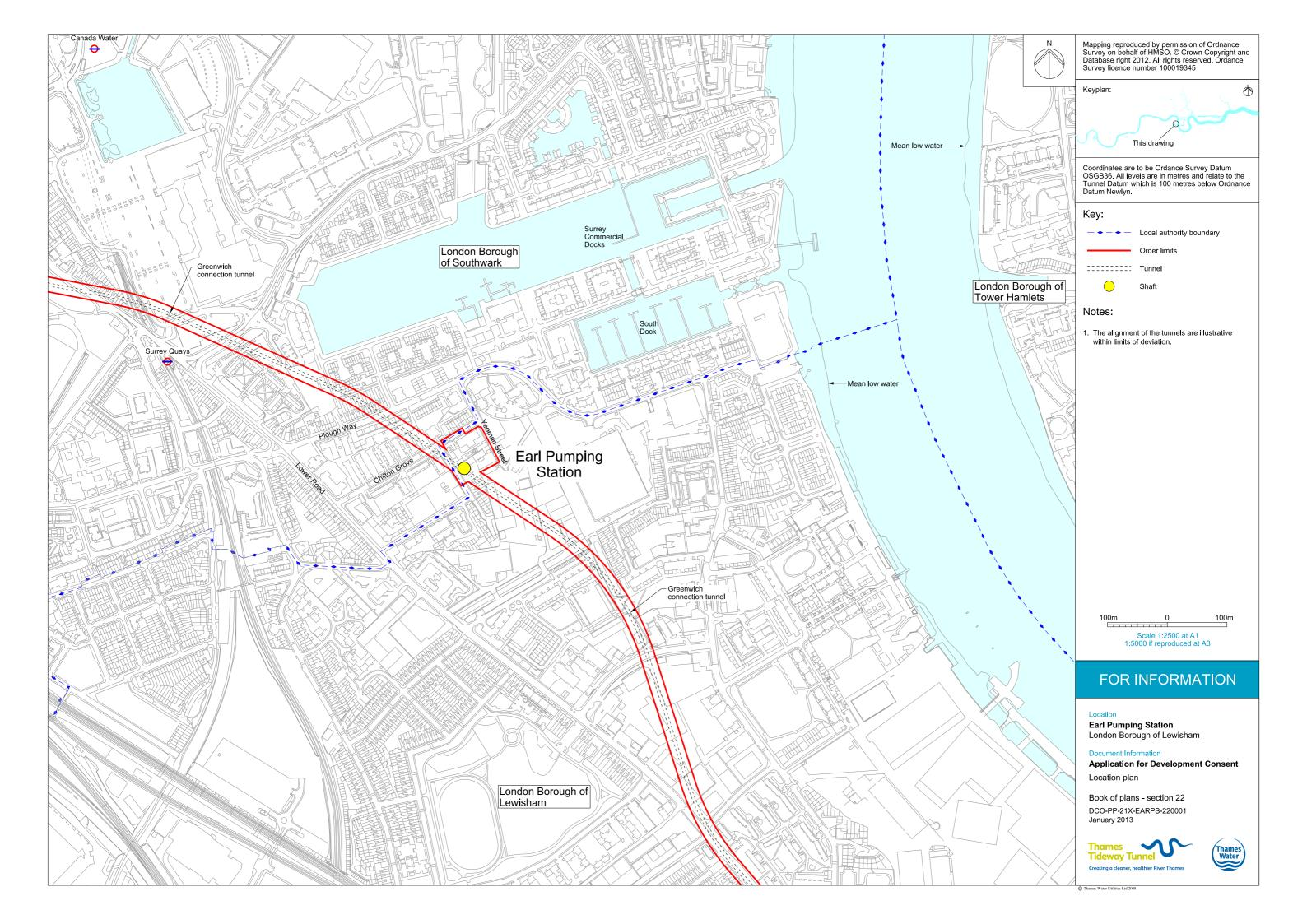
Вох	Folder/Volume	Section	Location	Drawing type or site location
61	1	1	Project-wide drawings	Works plan and sections
		2	Project-wide drawings	Land acquisition plans
		3	Project-wide drawings	Land plans
		4	Project-wide drawings	Crown and special category land plans
	2	5	Site drawings	Acton Storm Tanks
		6	Site drawings	Hammersmith Pumping Station
		7	Site drawings	Barn Elms
		8	Site drawings	Putney Embankment Foreshore
		9	Site drawings	Carnwath Road Riverside
	3	10	Site drawings	Dormay Street
		11	Site drawings	King George's Park
		12	Site drawings	Falconbrook Pumping Station
		13	Site drawings	Cremorne Wharf Depot
		14	Site drawings	Chelsea Embankment Foreshore
		15	Site drawings	Kirtling Street
	4	16	Site drawings	Heathwall Pumping Station
		17	Site drawings	Albert Embankment Foreshore
		18	Site drawings	Victoria Embankment Foreshore
		19	Site drawings	Blackfriars Bridge Foreshore
62	5	20	Site drawings	Shad Thames Pumping Station
		21	Site drawings	Chambers Wharf
		22	Site drawings	Earl Pumping Station
		23	Site drawings	Deptford Church Street
	6	24	Site drawings	Greenwich Pumping Station
		25	Site drawings	King Edward Memorial Park Foreshore
		26	Site drawings	Bekesbourne Street
		27	Site drawings	Abbey Mils Pumping Station
		28	Site drawings	Beckton Sewage Treatment Works.
		29	Project-wide drawings	Ventilation columns

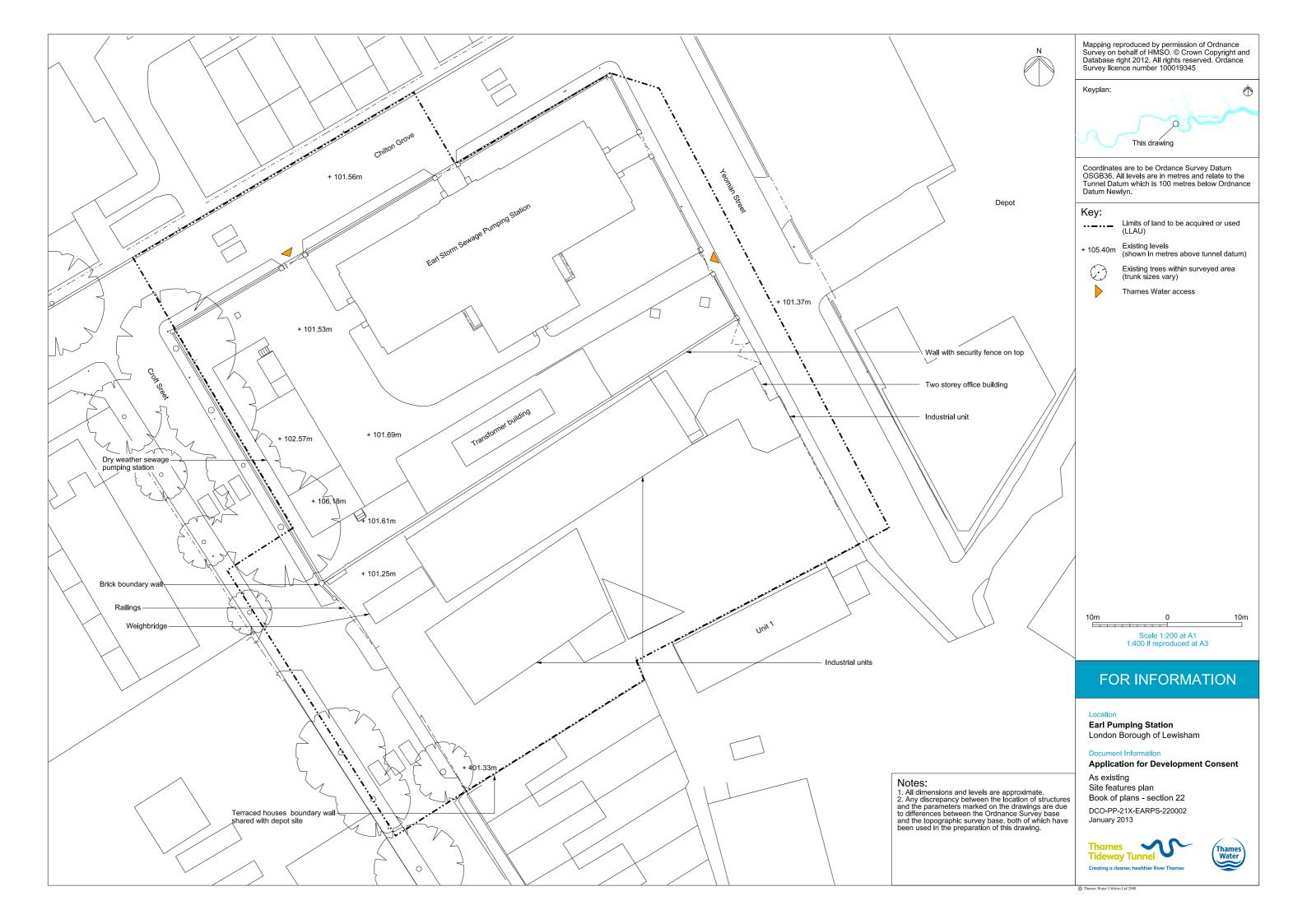
This volume is Volume 5

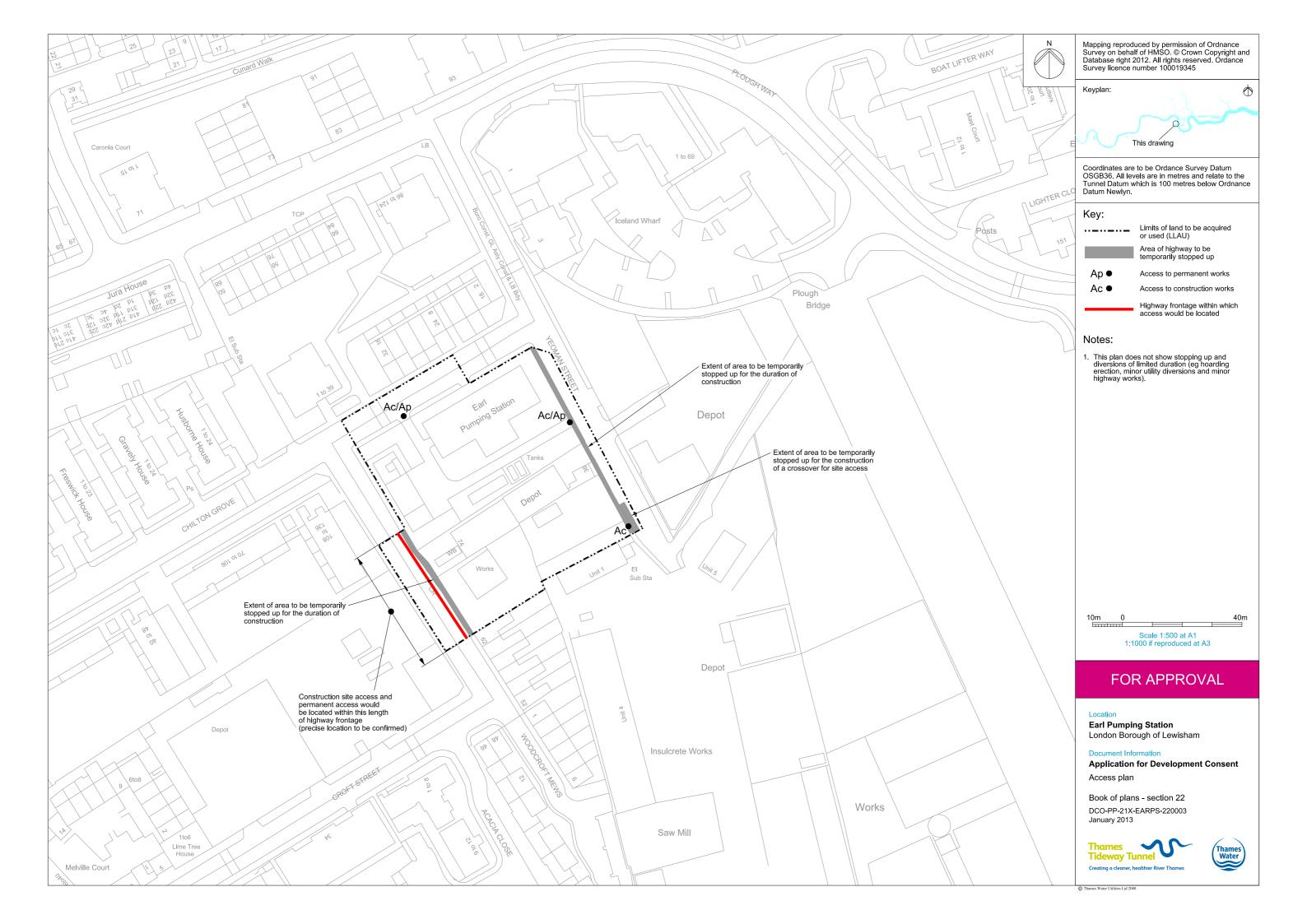
### Volume 5

Drawing Title	Sheet No.	Drawing number			
Section 22: Earl Pumping Station					
Location plan		DCO-PP-21X-EARPS-220001			
As existing site features plan		DCO-PP-21X-EARPS-220002			
Access plan		DCO-PP-21X-EARPS-220003			
Demolition and site clearance		DCO-PP-21X-EARPS-220004			
Site works parameter plan		DCO-PP-21X-EARPS-220005			
Site works parameter key plan		DCO-PP-21X-EARPS-220006			
Permanent works layout		DCO-PP-21X-EARPS-220007			
Proposed landscape plan		DCO-PP-21X-EARPS-220008			
Section AA		DCO-PP-21X-EARPS-220009			
As existing and proposed west elevation		DCO-PP-21X-EARPS-220010			
As existing and proposed north elevation		DCO-PP-21X-EARPS-220011			
Construction phases - phase 1 Site setup and shaft construction		DCO-PP-21X-EARPS-220012			
Construction phases - phase 2 Construction of other structures		DCO-PP-21X-EARPS-220013			
Highway layout during construction - Phase 1*		DCO-PP-21X-EARPS-220016			
Highway layout during construction - Phase 2*		DCO-PP-21X-EARPS-220017			
Permanent highway layout*		DCO-PP-21X-EARPS-220018			

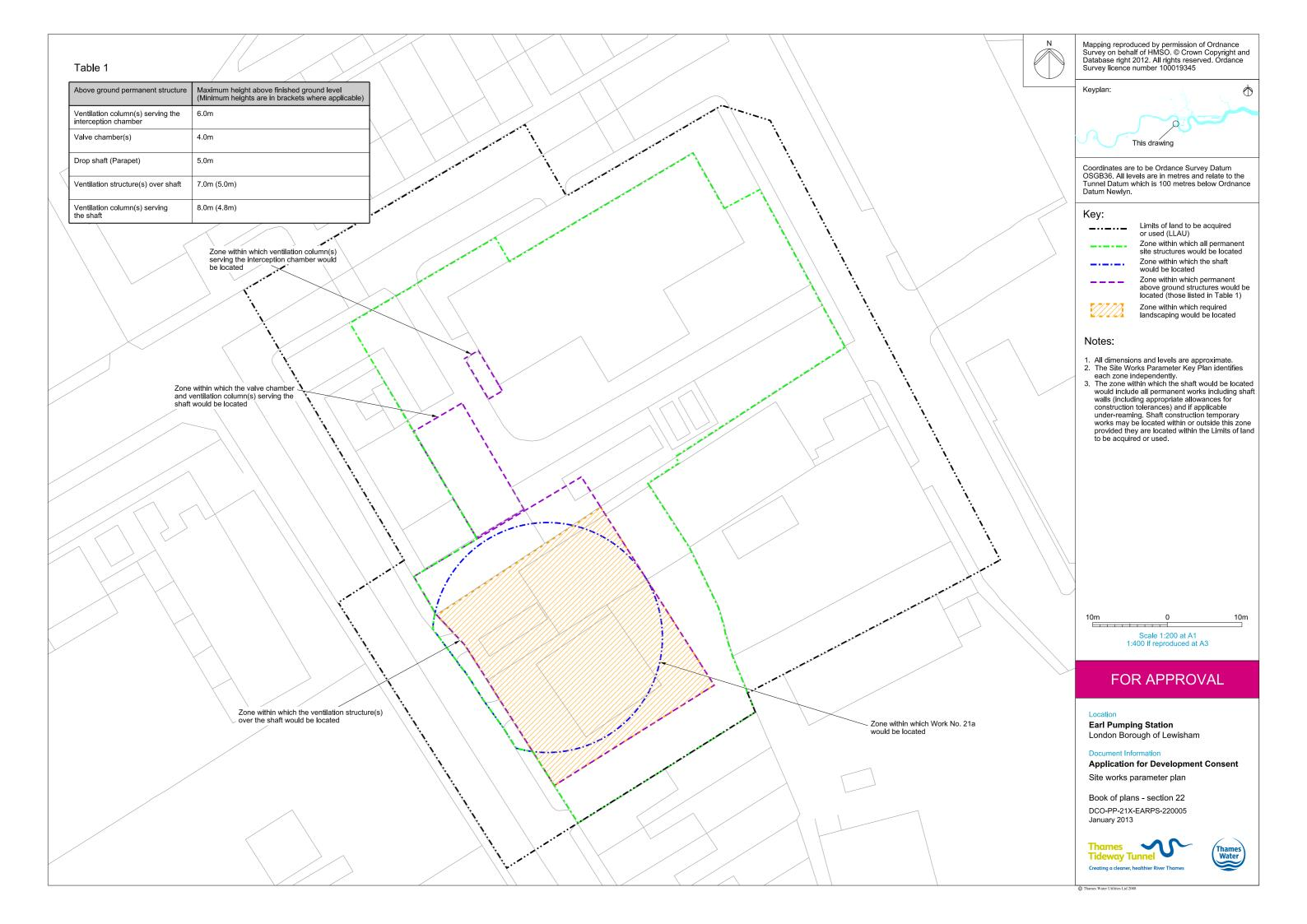
<sup>\*</sup> Schedules of associated highway works are located in the *Transport Assessment* 



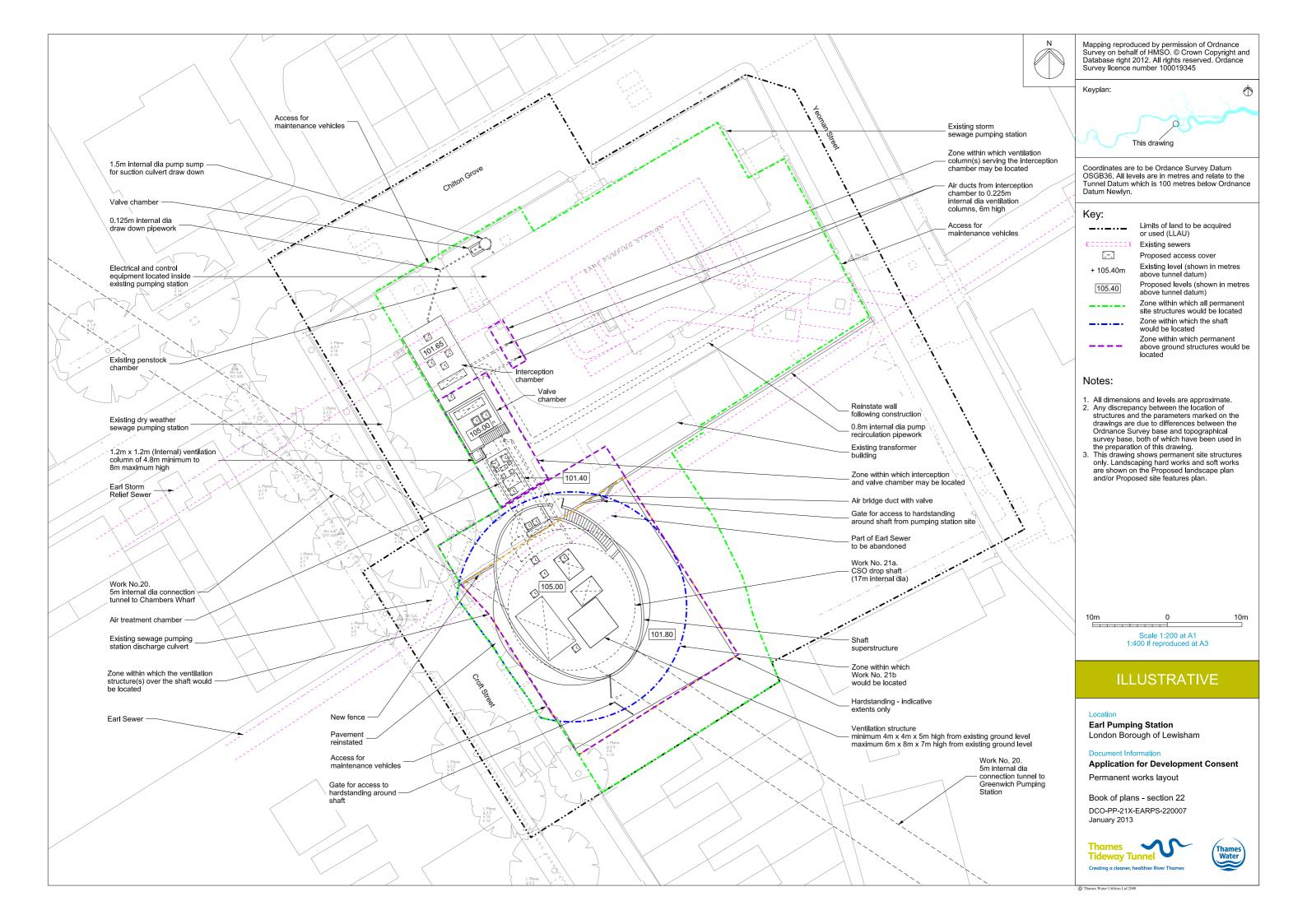


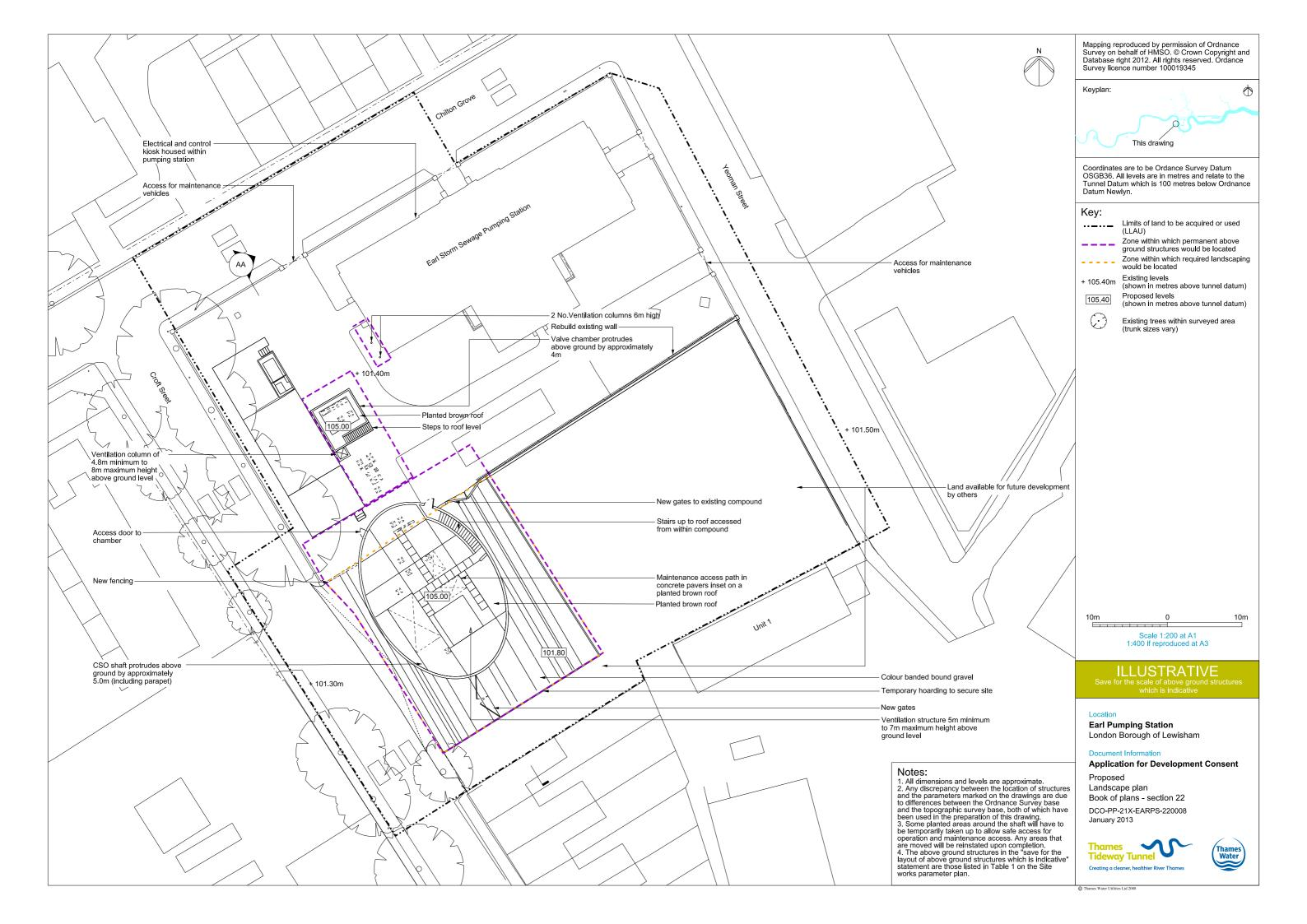


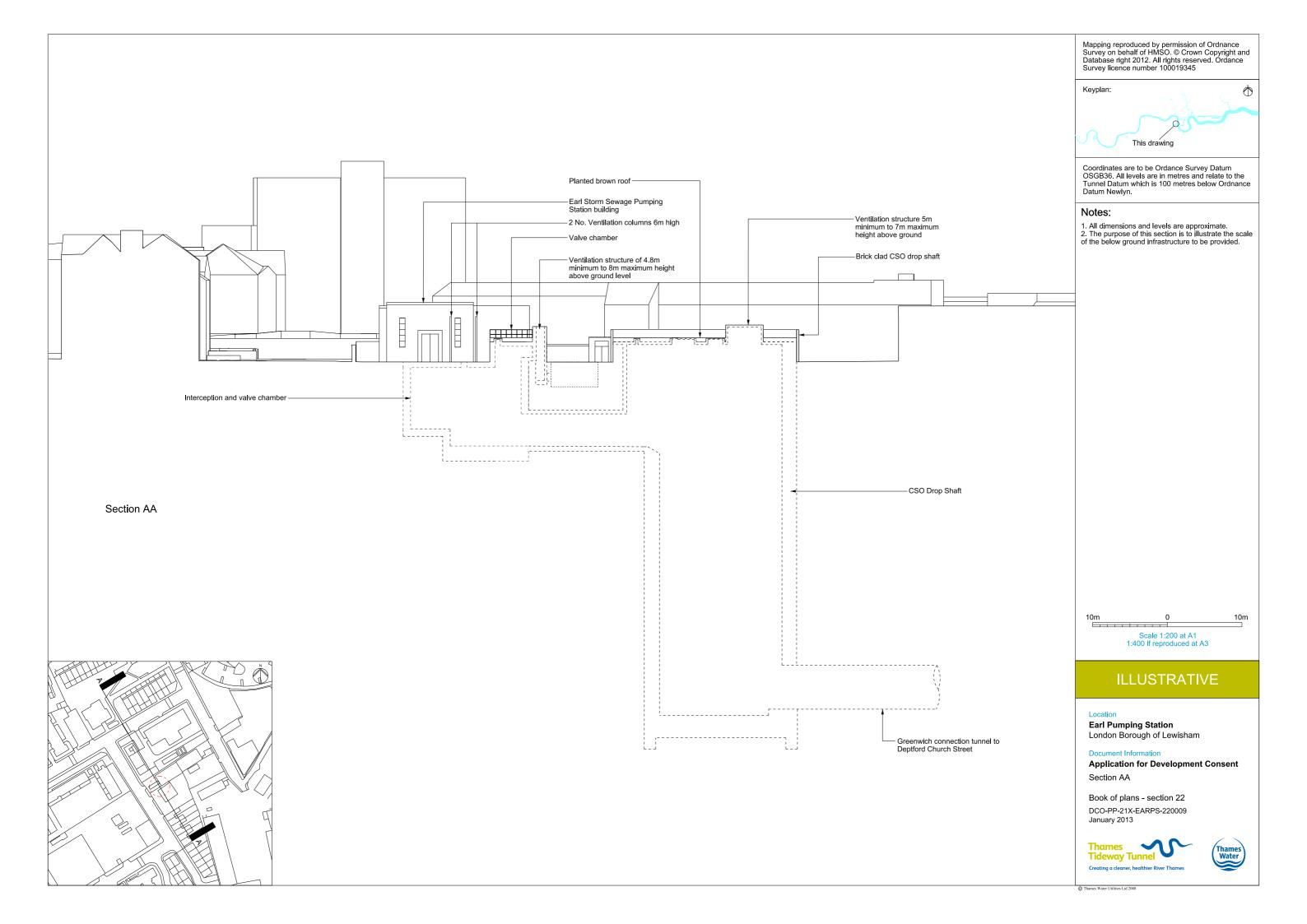


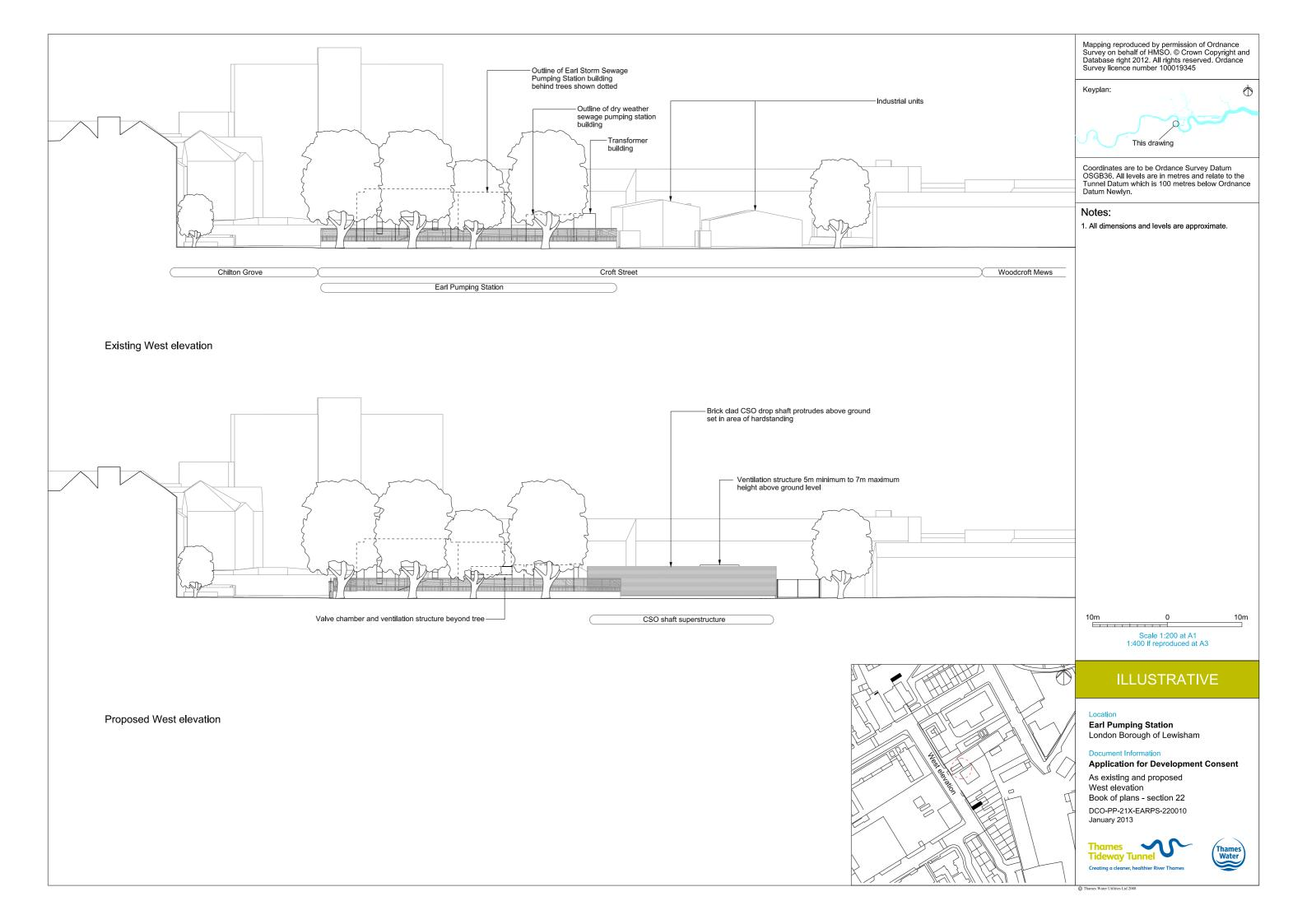


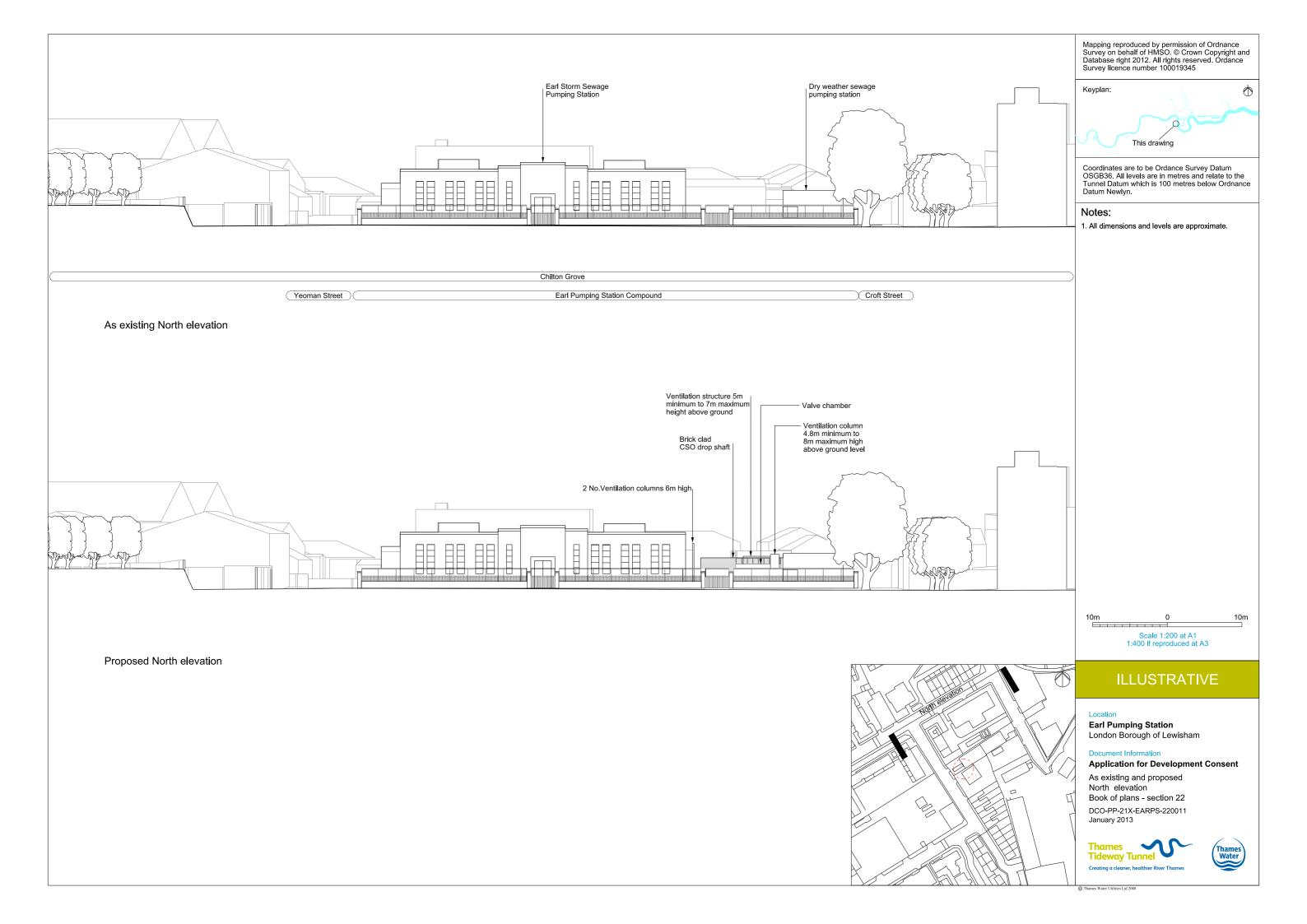


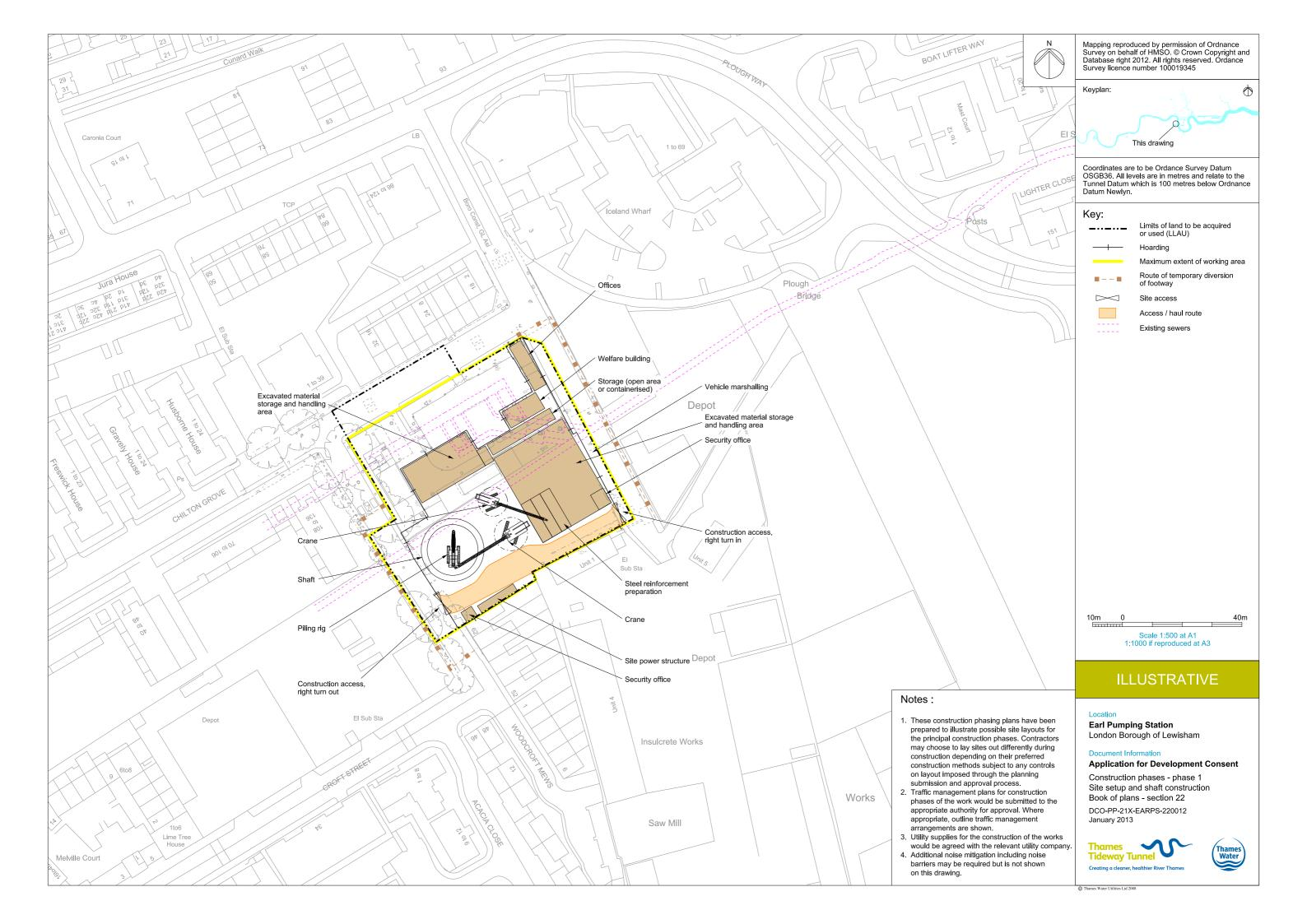


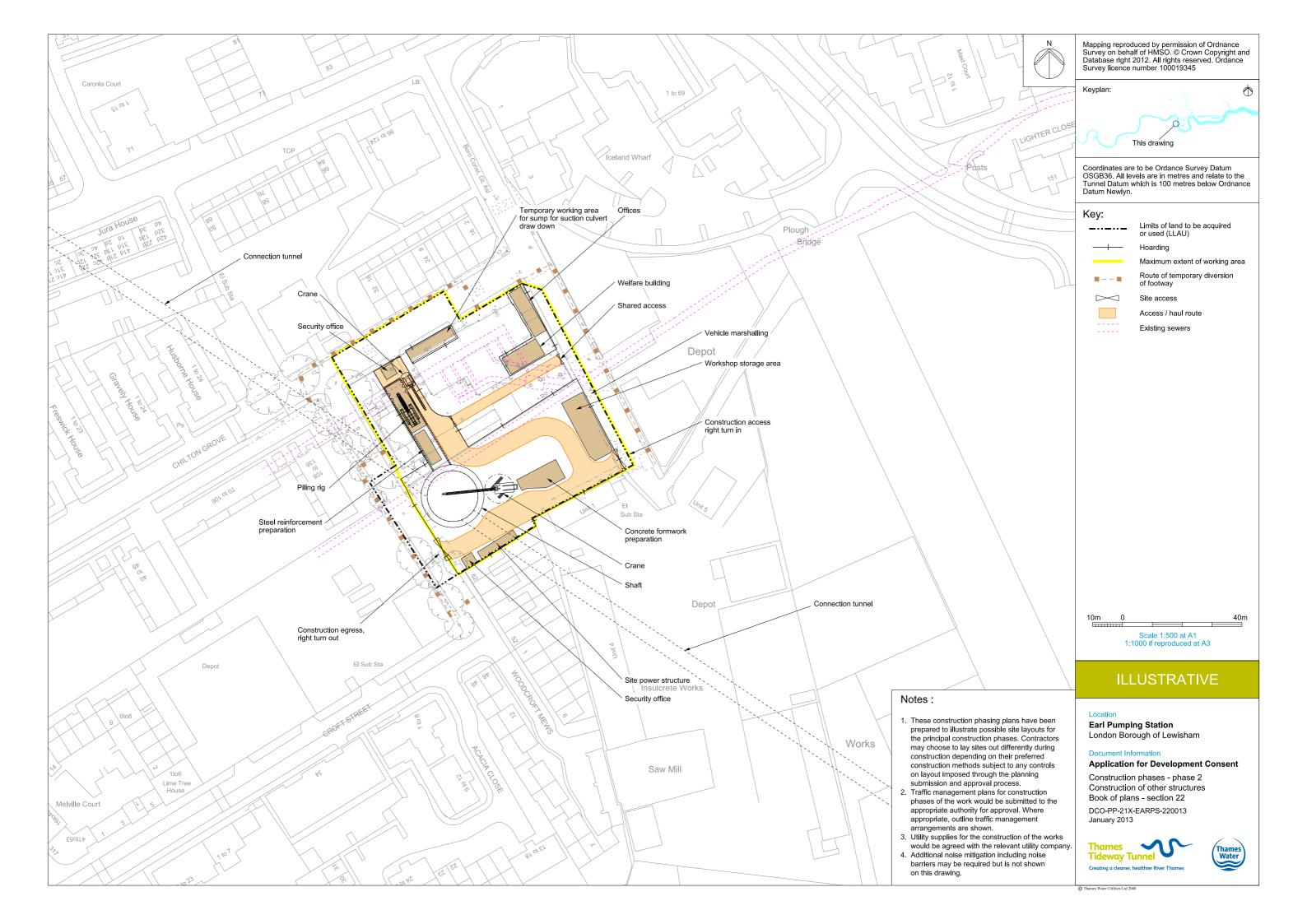


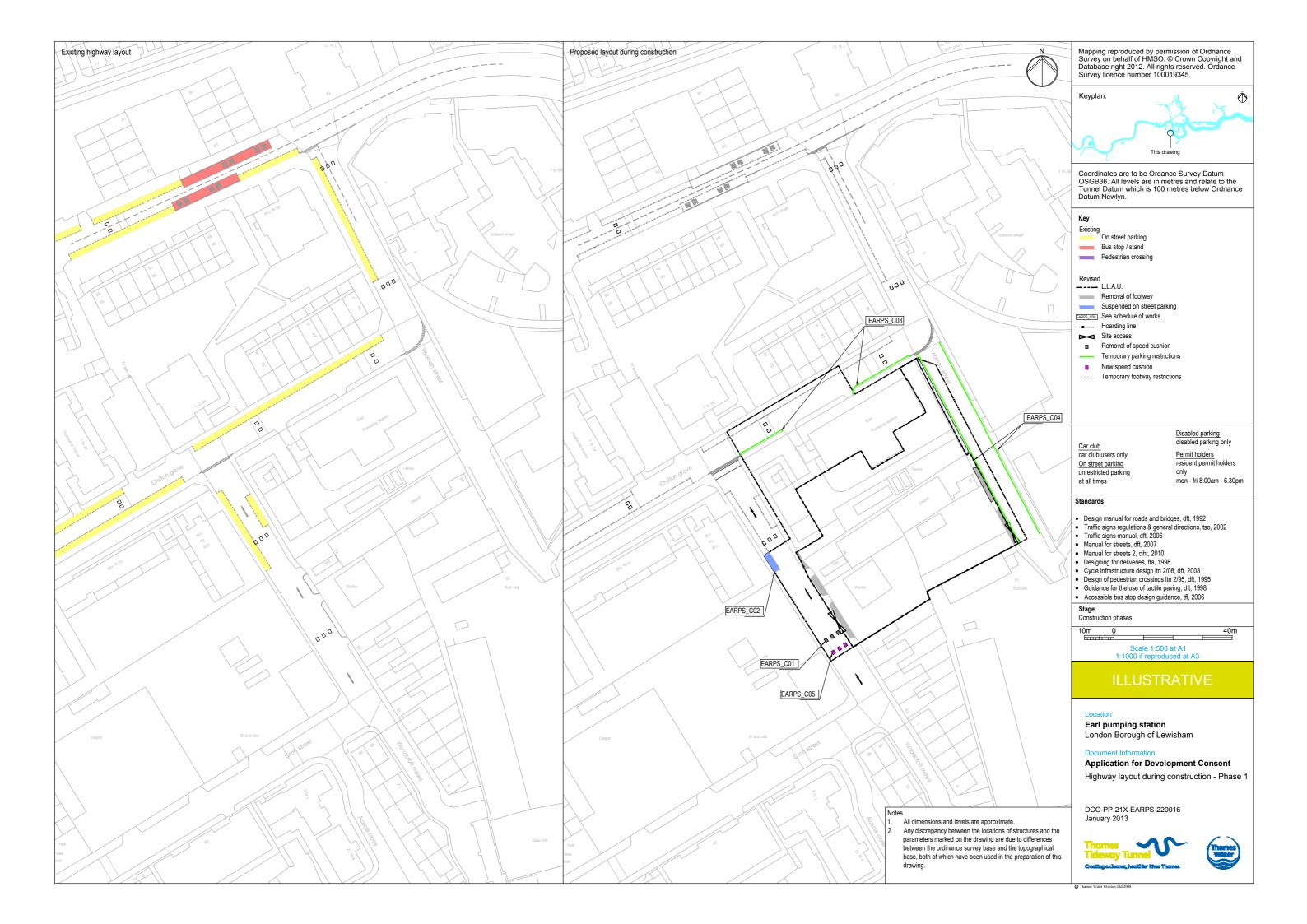


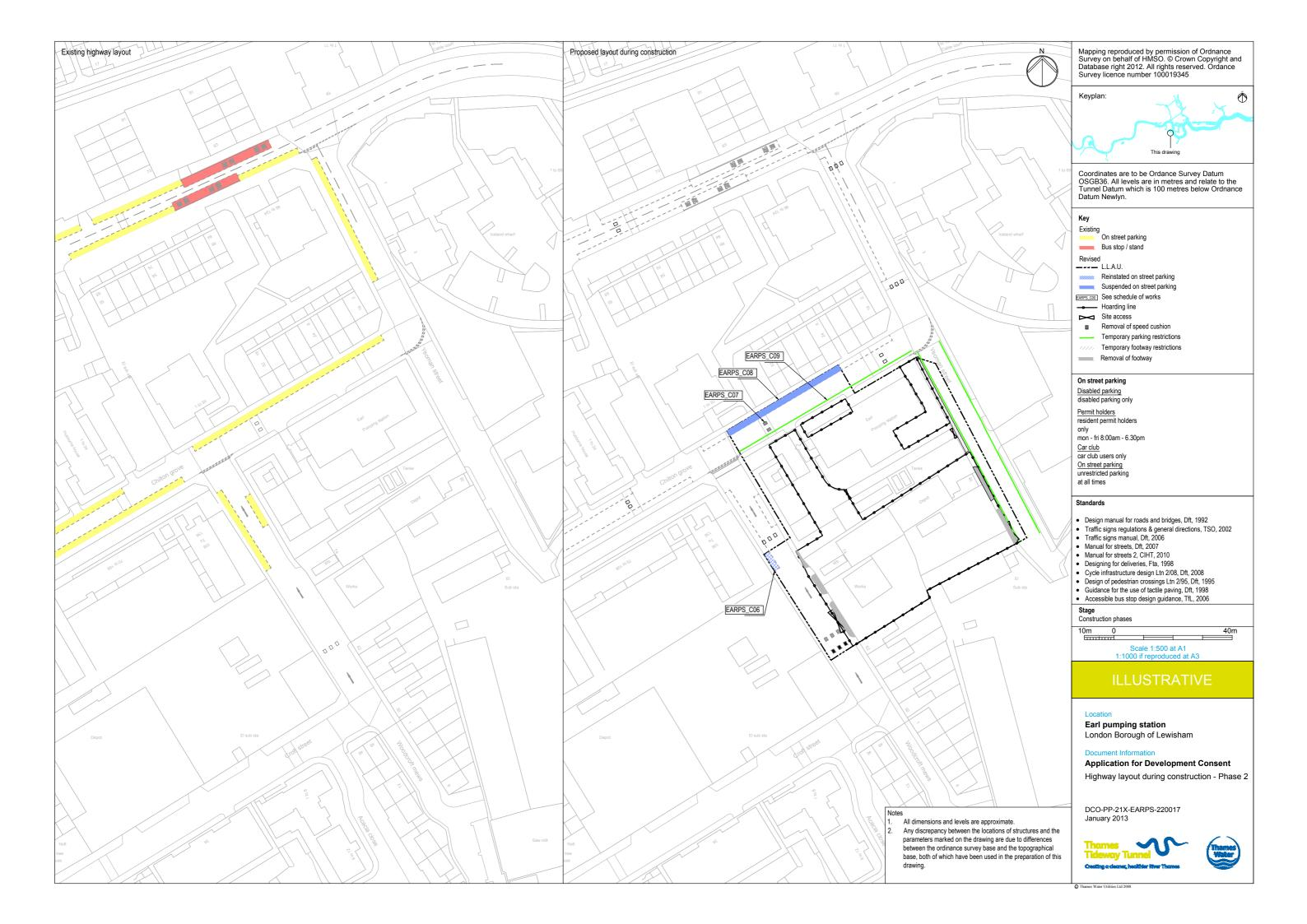


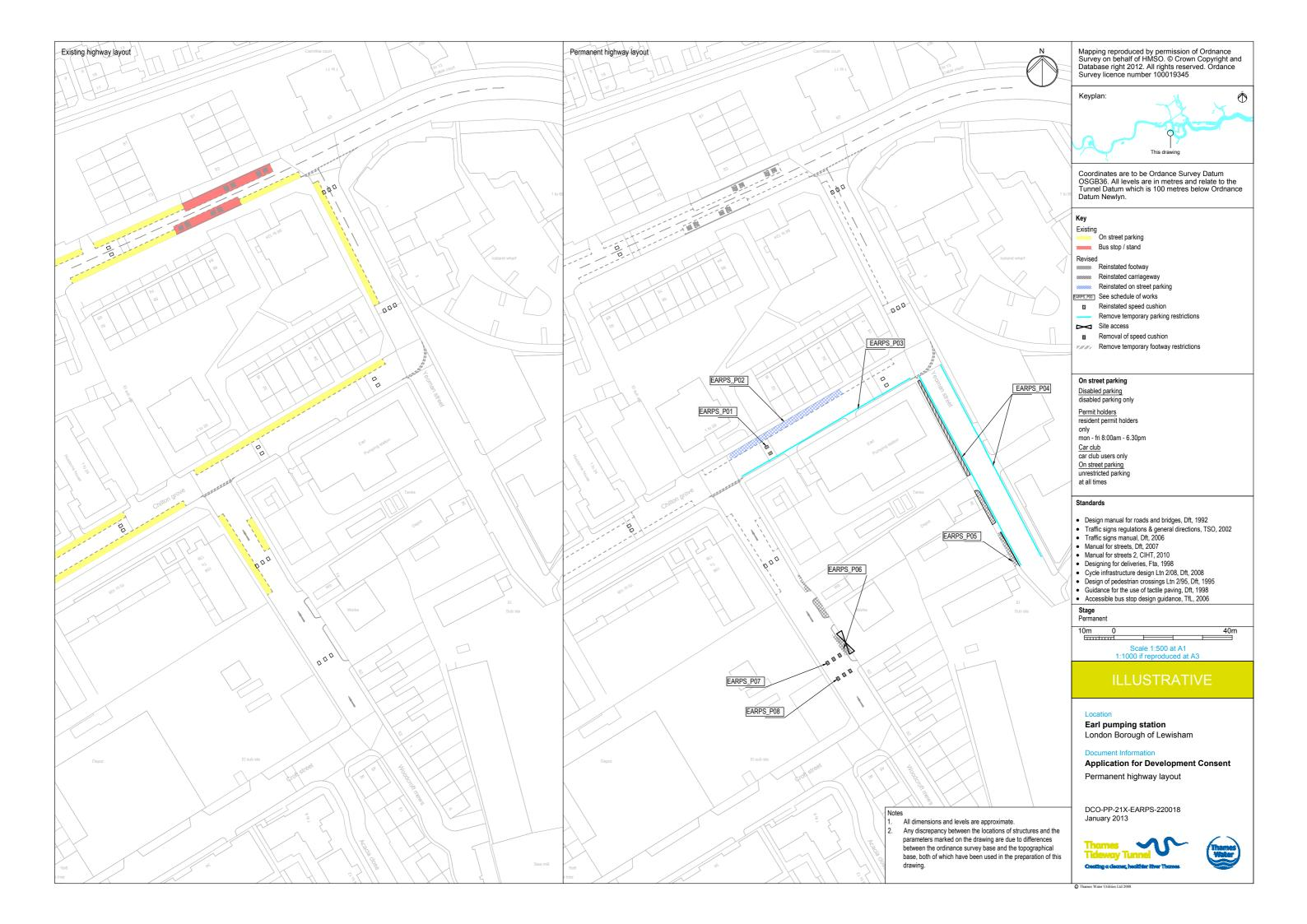















#### Copyright notice

Copyright © Thames Water Utilities Limited January 2013. All rights reserved.

Any plans, drawings, designs and materials (materials) submitted by Thames Water Utilities Limited (Thames Water) as part of this application for Development Consent to the Planning Inspectorate are protected by copyright. You may only use this material (including making copies of it) in order to (a) inspect those plans, drawings, designs and materials at a more convenient time or place; or (b) to facilitate the exercise of a right to participate in the pre-examination or examination stages of the application which is available under the Planning Act 2008 and related regulations. Use for any other purpose is prohibited and further copies must not be made without the prior written consent of Thames Water.

#### Thames Water Utilities Limited

Clearwater Court, Vastern Road, Reading RG1 8DB

The Thames Water logo and Thames Tideway Tunnel logo are © Thames Water Utilities Limited. All rights reserved.

