Thames Tideway Tunnel Thames Water Utilities Limited

Application for Development Consent

Application Reference Number: WWO10001

Book of Plans


Doc Ref: **2.15**

Kirtling Street

APFP Regulations 2009: Regulation **5(2)(k), (o)**







Application for Development Consent: Book of Plans

List of Volumes

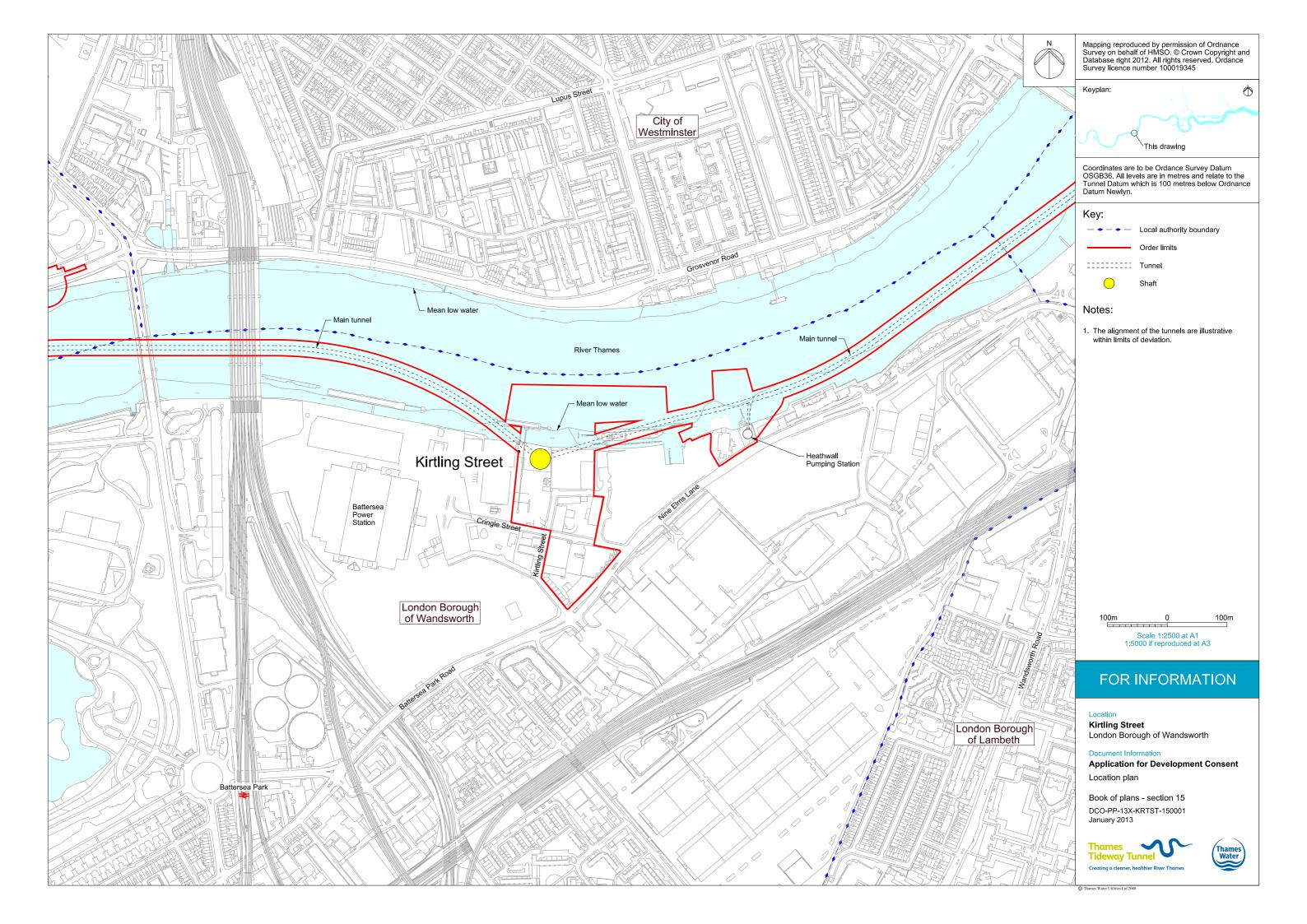
Box	Volume	Section	Location	Drawing type or site location
		1	Project-wide drawings	Works plan and sections
	1	2	Project-wide drawings	Land acquisition plans
		3	Project-wide drawings	Land plans
		4	Project-wide drawings	Crown and special category land plans
		5	Site drawings	Acton Storm Tanks
		6	Site drawings	Hammersmith Pumping Station
	2	7	Site drawings	Barn Elms
61		8	Site drawings	Putney Embankment Foreshore
		9	Site drawings	Carnwath Road Riverside
		10	Site drawings	Dormay Street
		11	Site drawings	King George's Park
	3	12	Site drawings	Falconbrook Pumping Station
		13	Site drawings	Cremorne Wharf Depot
		14	Site drawings	Chelsea Embankment Foreshore
		15	Site drawings	Kirtling Street
		16	Site drawings	Heathwall Pumping Station
	4	17	Site drawings	Albert Embankment Foreshore
		18	Site drawings	Victoria Embankment Foreshore
		19	Site drawings	Blackfriars Bridge Foreshore
		19 20	Site drawings Site drawings	Blackfriars Bridge Foreshore Shad Thames Pumping Station
	5		+	-
62	5	20	Site drawings	Shad Thames Pumping Station
62	5	20 21	Site drawings Site drawings	Shad Thames Pumping Station Chambers Wharf
62	5	20 21 22	Site drawings Site drawings Site drawings	Shad Thames Pumping Station Chambers Wharf Earl Pumping Station
62	5	20 21 22 23	Site drawings Site drawings Site drawings Site drawings	Shad Thames Pumping Station Chambers Wharf Earl Pumping Station Deptford Church Street
62	5	20 21 22 23 24	Site drawings Site drawings Site drawings Site drawings Site drawings	Shad Thames Pumping Station Chambers Wharf Earl Pumping Station Deptford Church Street Greenwich Pumping Station
62		20 21 22 23 24 25	Site drawings	Shad Thames Pumping Station Chambers Wharf Earl Pumping Station Deptford Church Street Greenwich Pumping Station King Edward Memorial Park Foreshore
62		20 21 22 23 24 25 26	Site drawings	Shad Thames Pumping Station Chambers Wharf Earl Pumping Station Deptford Church Street Greenwich Pumping Station King Edward Memorial Park Foreshore Bekesbourne Street

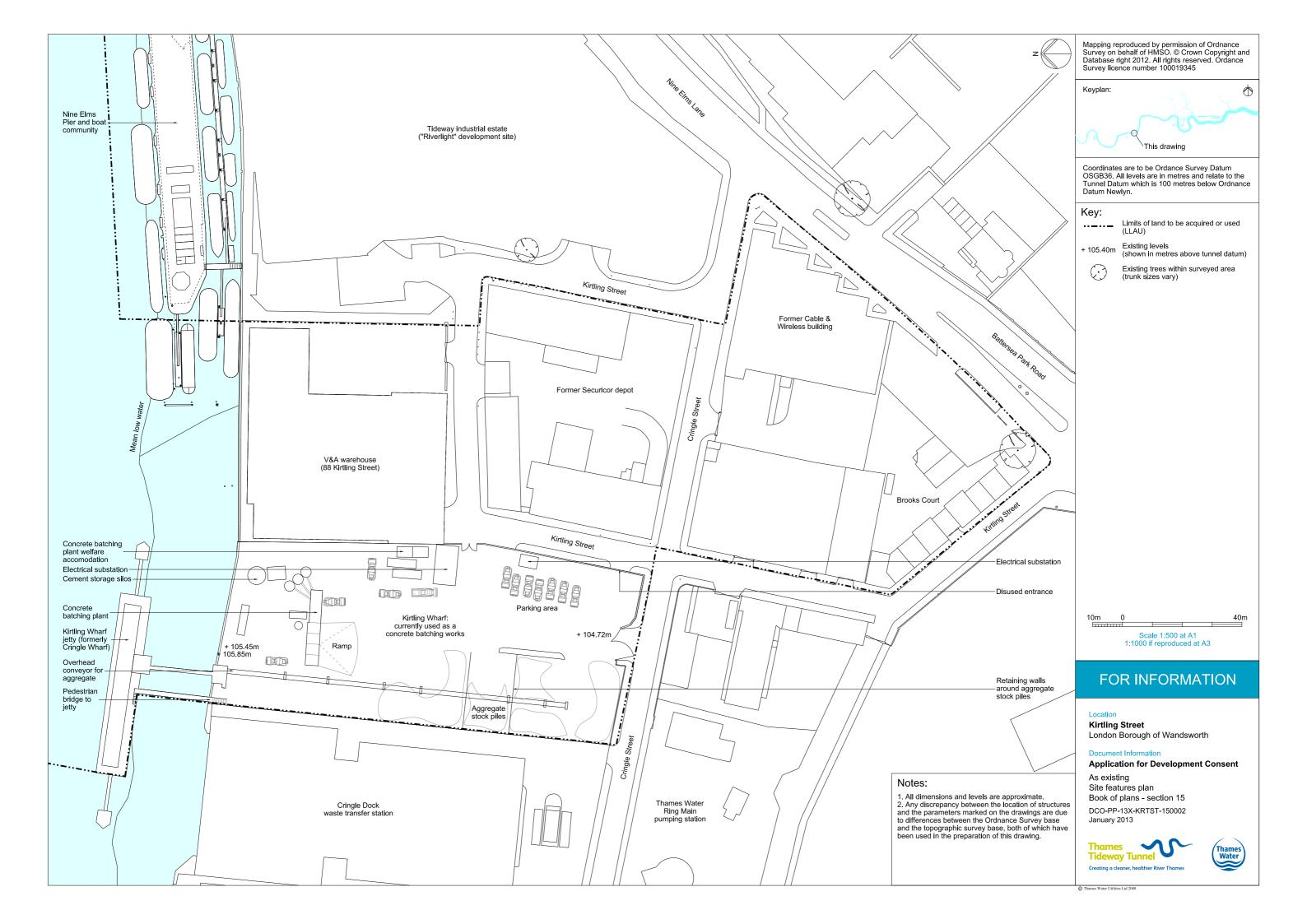
This volume is Volume 3

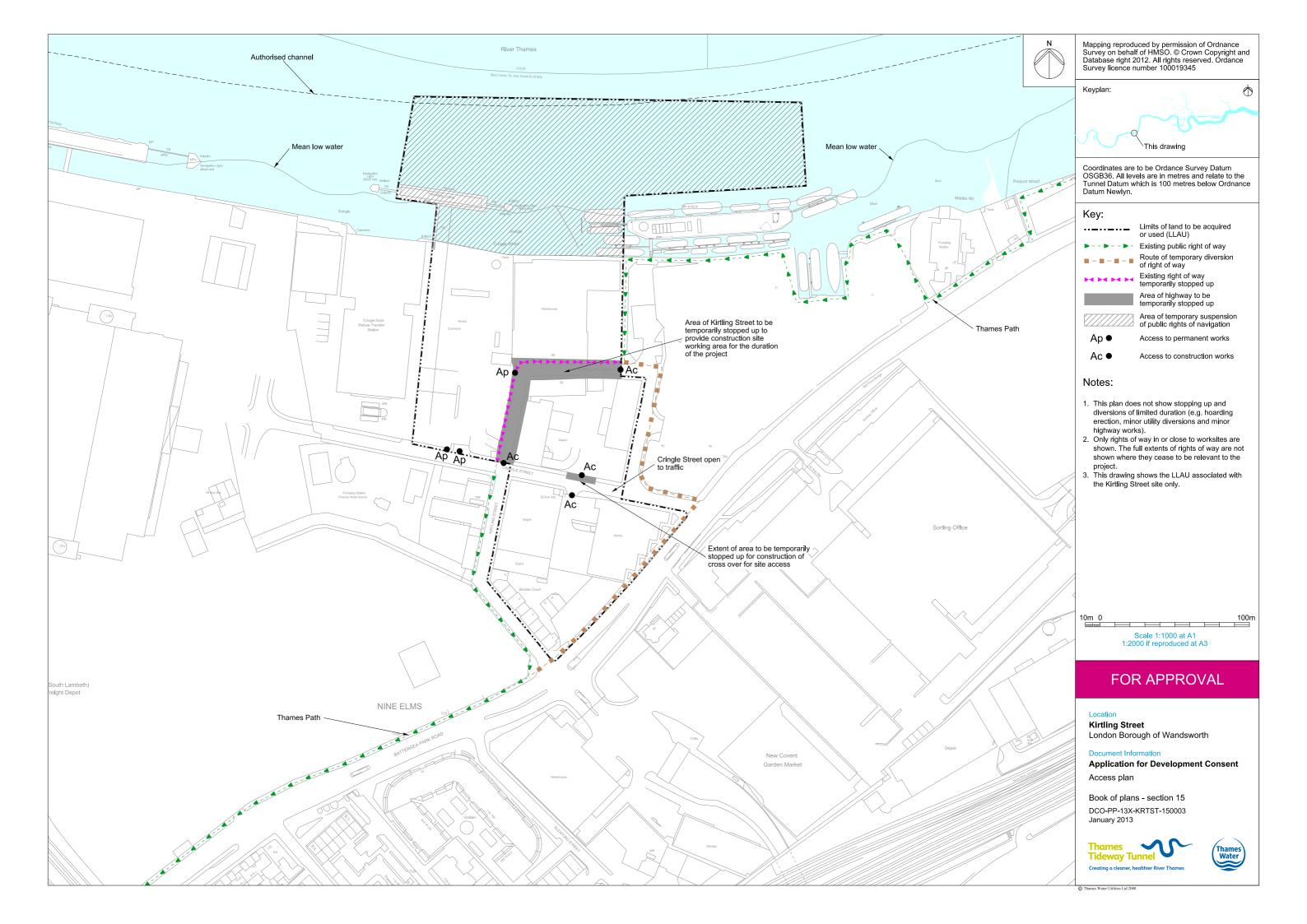
Volume 3

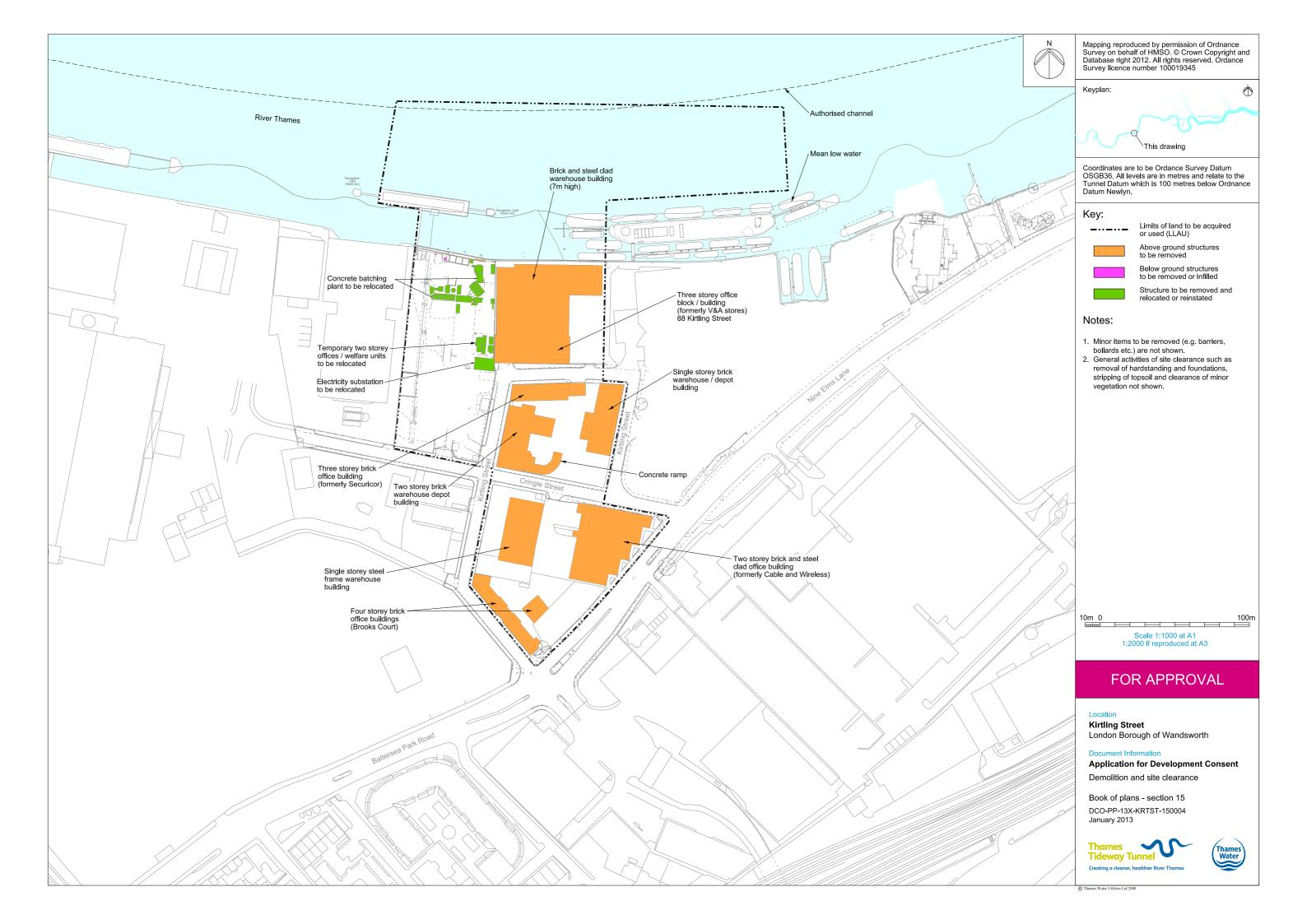
Drawing Title	Sheet No.	Drawing number			
Section 15: Kirtling Street					
Location plan		DCO-PP-13X-KRTST-150001			
As existing site features plan		DCO-PP-13X-KRTST-150002			
Access plan		DCO-PP-13X-KRTST-150003			
Demolition and site clearance		DCO-PP-13X-KRTST-150004			
Site works parameter plan		DCO-PP-13X-KRTST-150005			
Site works parameter key plan		DCO-PP-13X-KRTST-150006			
Permanent works layout		DCO-PP-13X-KRTST-150007			
Proposed landscape plan		DCO-PP-13X-KRTST-150008			
Section AA		DCO-PP-13X-KRTST-150009			
As existing and proposed north elevation		DCO-PP-13X-KRTST-150010			
Kiosk and ventilation column design intent		DCO-PP-13X-KRTST-150011			
Construction phases - phase 1 Site setup and shaft construction		DCO-PP-13X-KRTST-150012			
Construction phases - phase 2 Tunnelling		DCO-PP-13X-KRTST-150013			
Construction phases - phase 3 Secondary lining		DCO-PP-13X-KRTST-150014			
Construction phases - phase 4 Site demobilisation		DCO-PP-13X-KRTST-150015			
Highway layout during construction (Area 1) Ph 1 – 3*		DCO-PP-13X-KRTST-150021			
Highway layout during construction (Area 1) Ph 1 - 3 (With Battersea PS)*		DCO-PP-13X-KRTST-150022			
Permanent highway layout - Area 1 work*		DCO-PP-13X-KRTST-150023			
Permanent highway layout - Area 1 work (With Battersea PS)*		DCO-PP-13X-KRTST-150024			

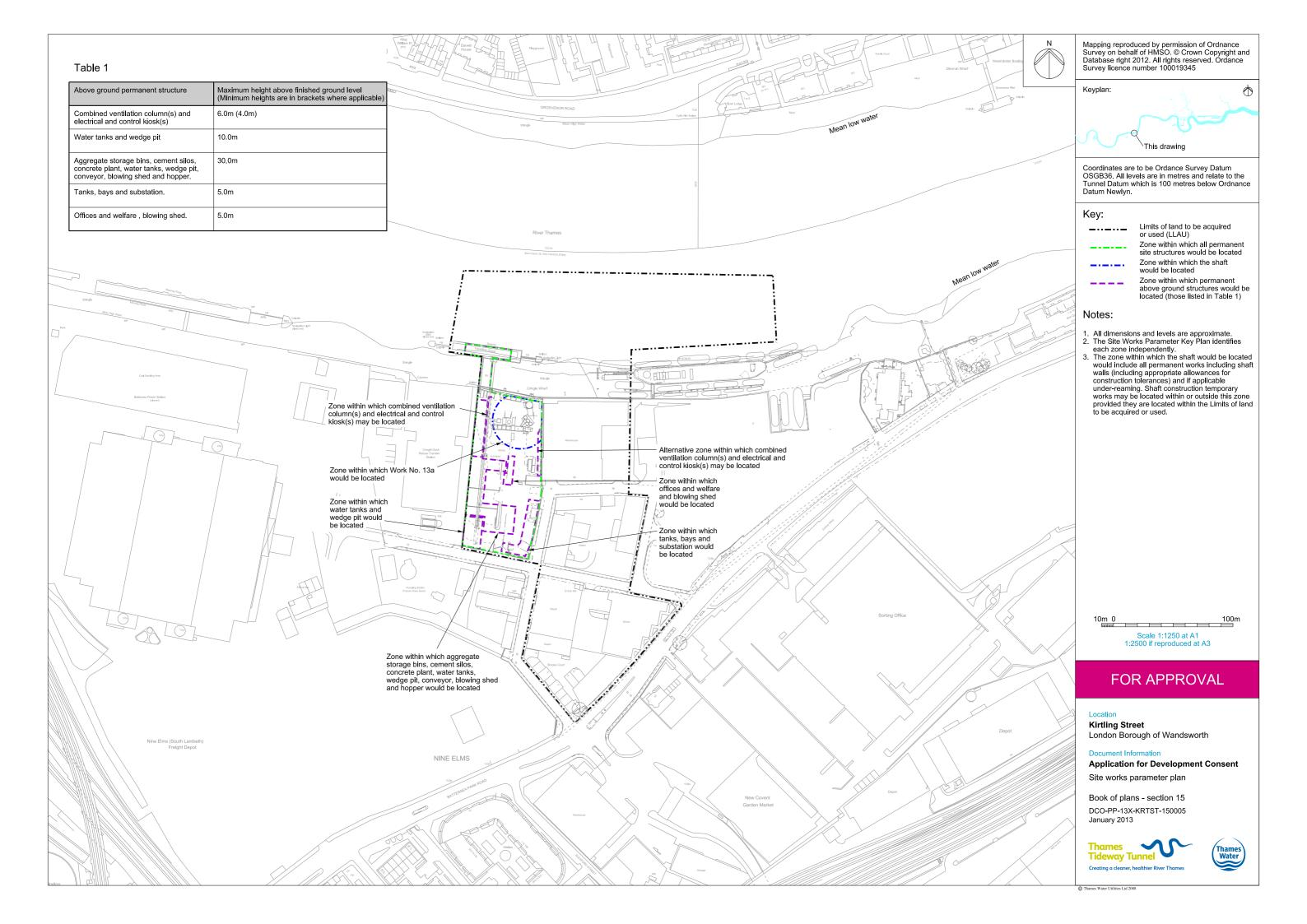
^{*} Schedules of associated highway works are located in the *Transport Assessment*



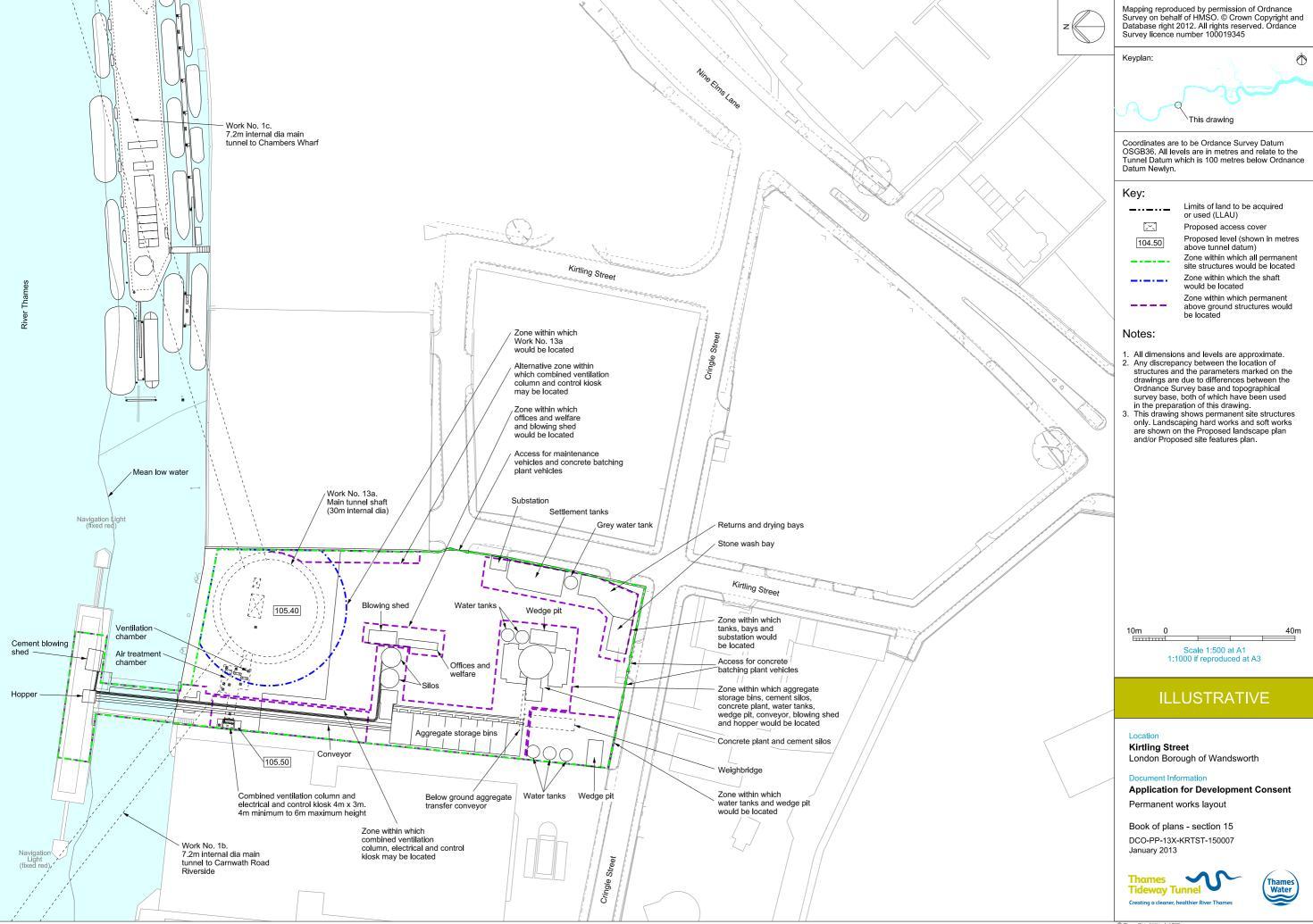


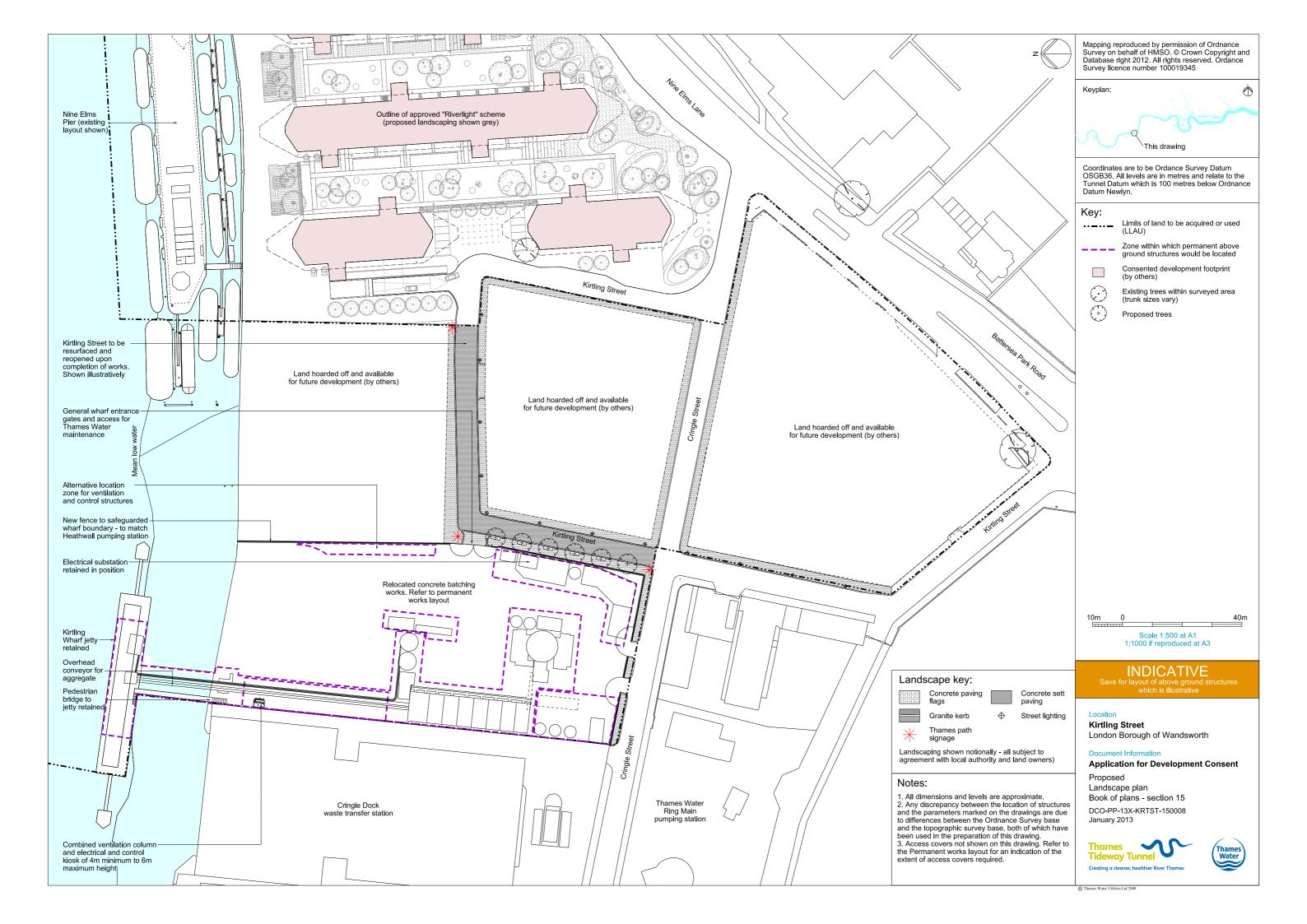


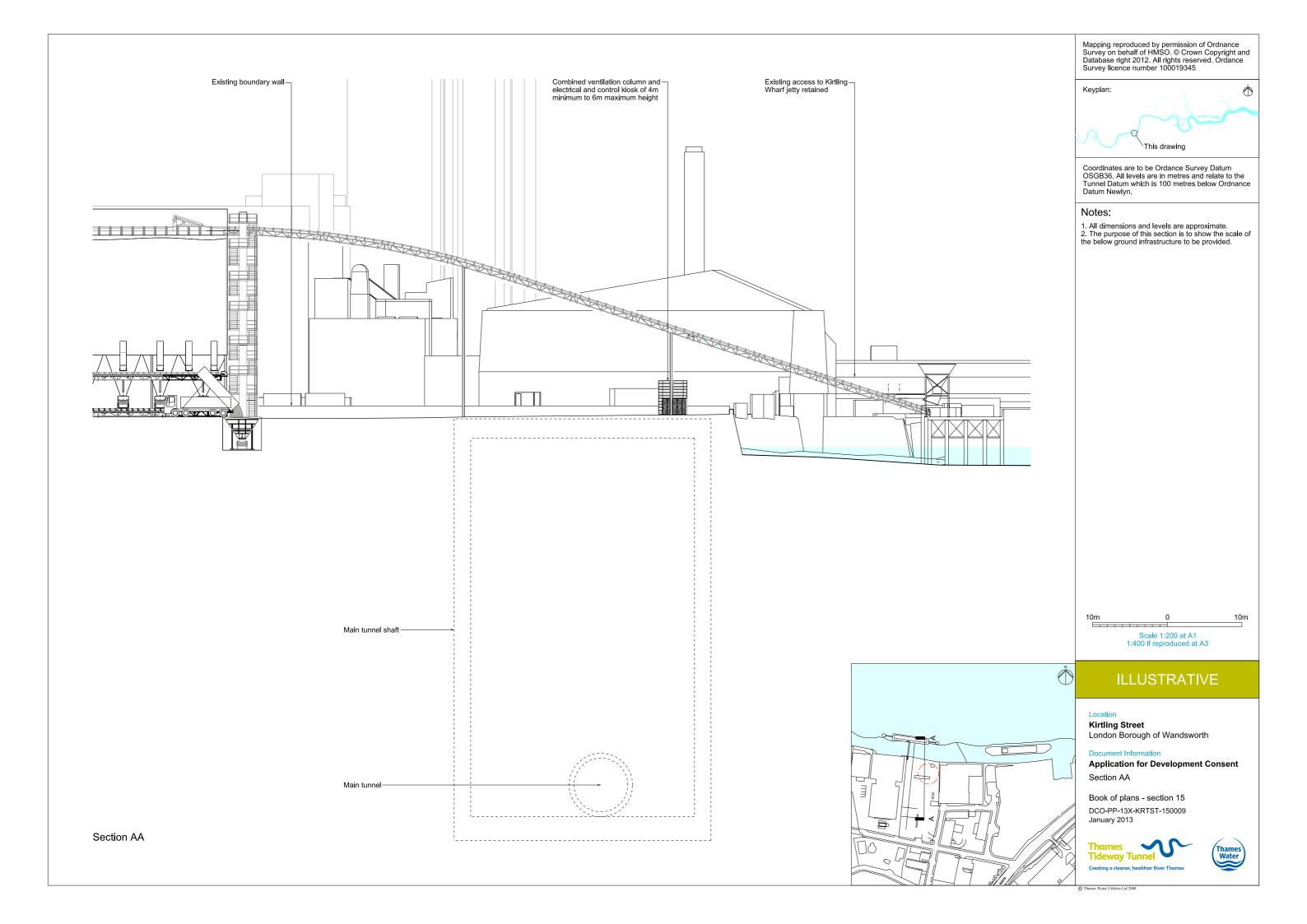


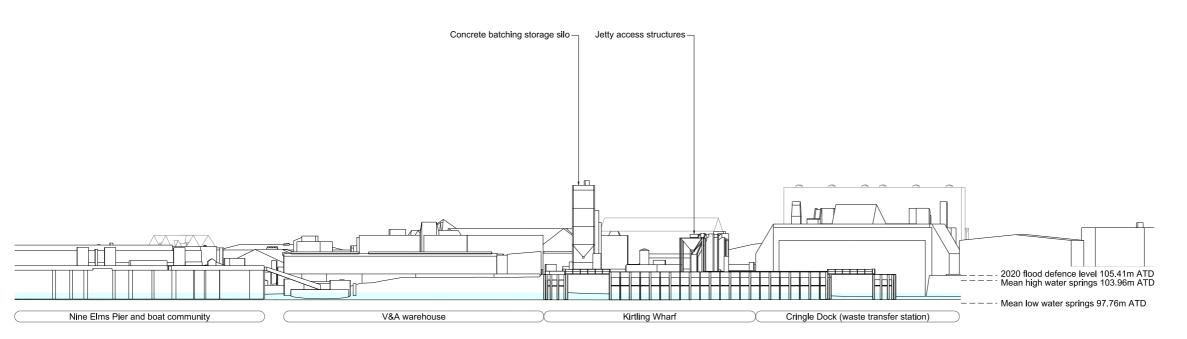




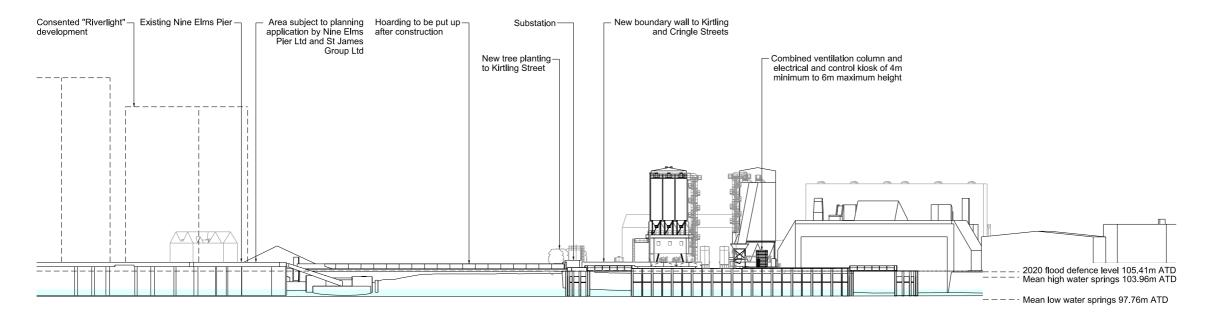




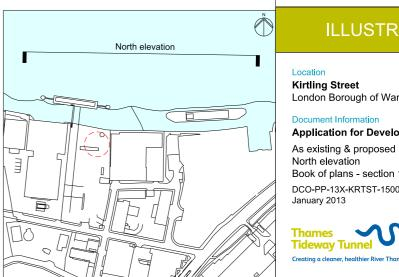




As existing North elevation



Proposed North elevation



Mapping reproduced by permission of Ordnance Survey on behalf of HMSO. © Crown Copyright and Database right 2012. All rights reserved. Ordance Survey licence number 100019345

Keyplan:

Coordinates are to be Ordance Survey Datum OSGB36. All levels are in metres and relate to the Tunnel Datum which is 100 metres below Ordnance Datum Newlyn.

Notes:

1. All dimensions and levels are approximate.

40m Scale 1:500 at A1 1:1000 if reproduced at A3

ILLUSTRATIVE

Kirtling Street

London Borough of Wandsworth

Document Information

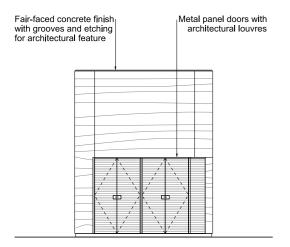
Application for Development Consent

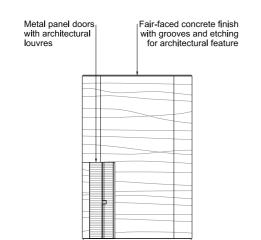
North elevation Book of plans - section 15 DCO-PP-13X-KRTST-150010

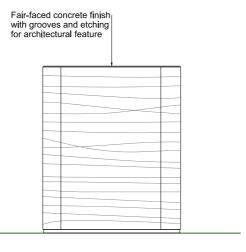
January 2013














East elevation

Scale 1:50



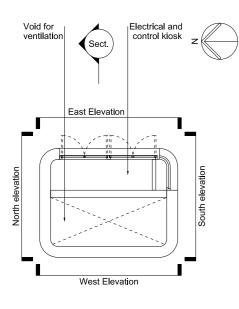
Scale 1:50

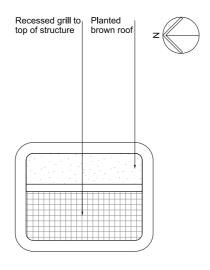
West elevation

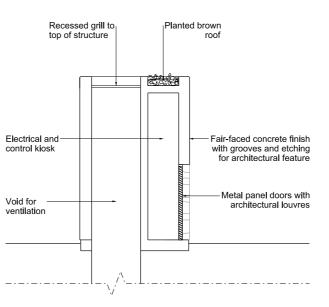
Scale 1:50

North elevation

Scale 1:50







Floor plan
Scale 1:50

Roof plan
Scale 1:50

Section
Scale 1:50

ILLUSTRATIVE

Scale 1:50 at A1 1:100 if reproduced at A3

Mapping reproduced by permission of Ordnance Survey on behalf of HMSO. © Crown Copyright and Database right 2012. All rights reserved. Ordance Survey licence number 100019345

Coordinates are to be Ordance Survey Datum OSGB36. All levels are in metres and relate to the Tunnel Datum which is 100 metres below Ordnance Datum Newlyn.

1. All dimensions and levels are approximate.

Keyplan:

Notes:

Locat

Kirtling Street

London Borough of Wandsworth

Document Information

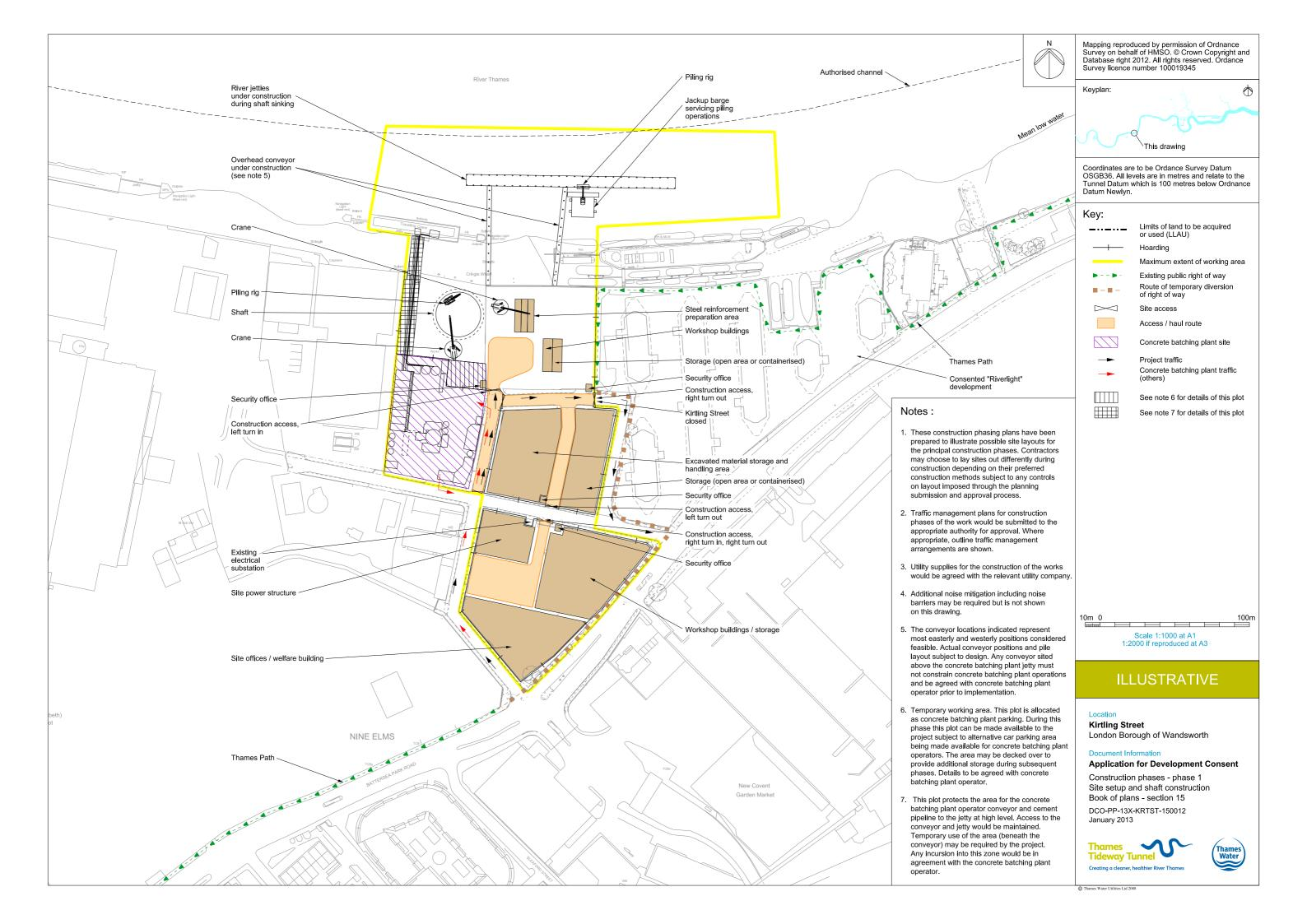
Application for Development Consent

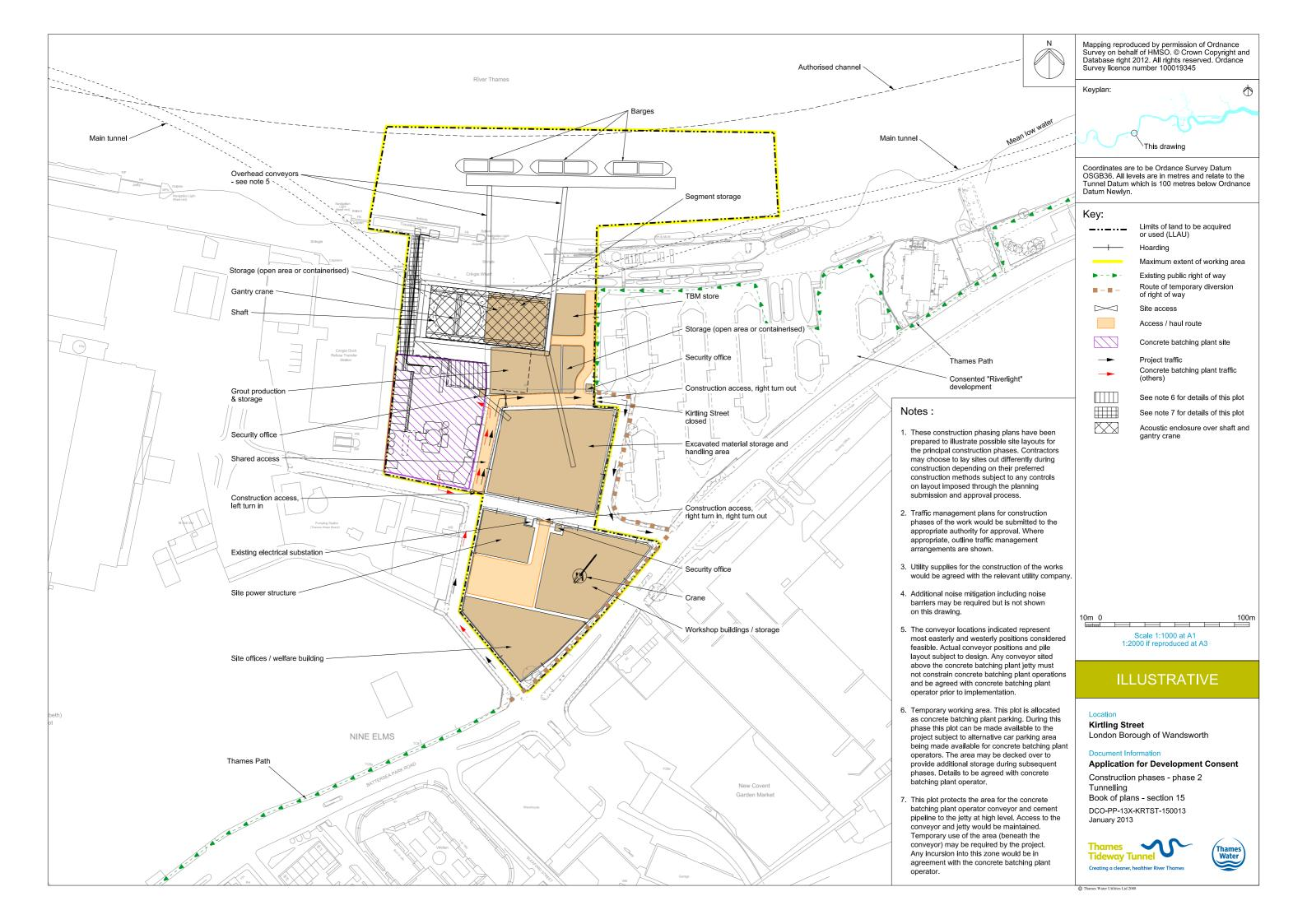
Kiosk and ventilation column Design intent Book of plans - section 15 DCO-PP-13X-KRTST-150011 January 2013

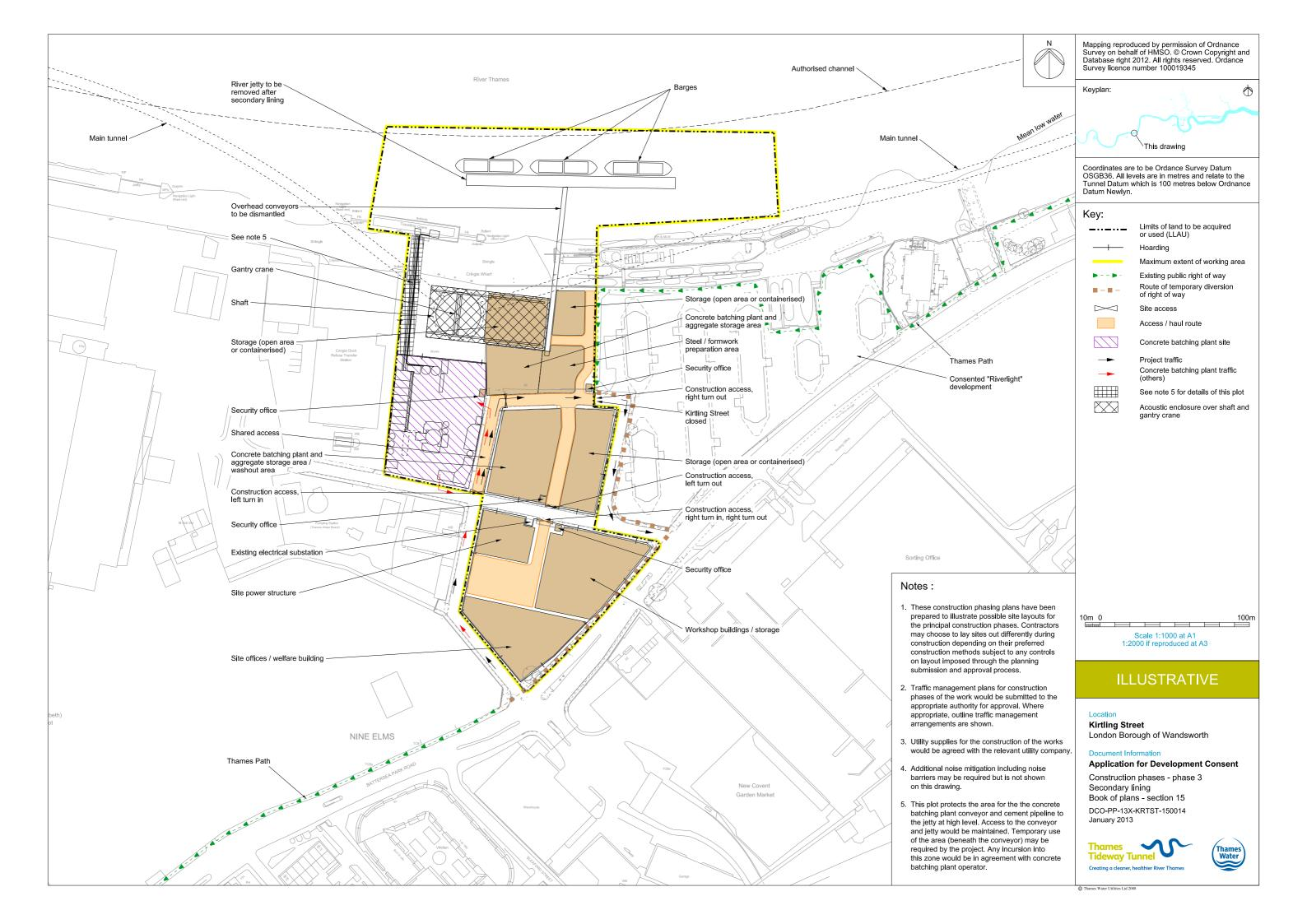


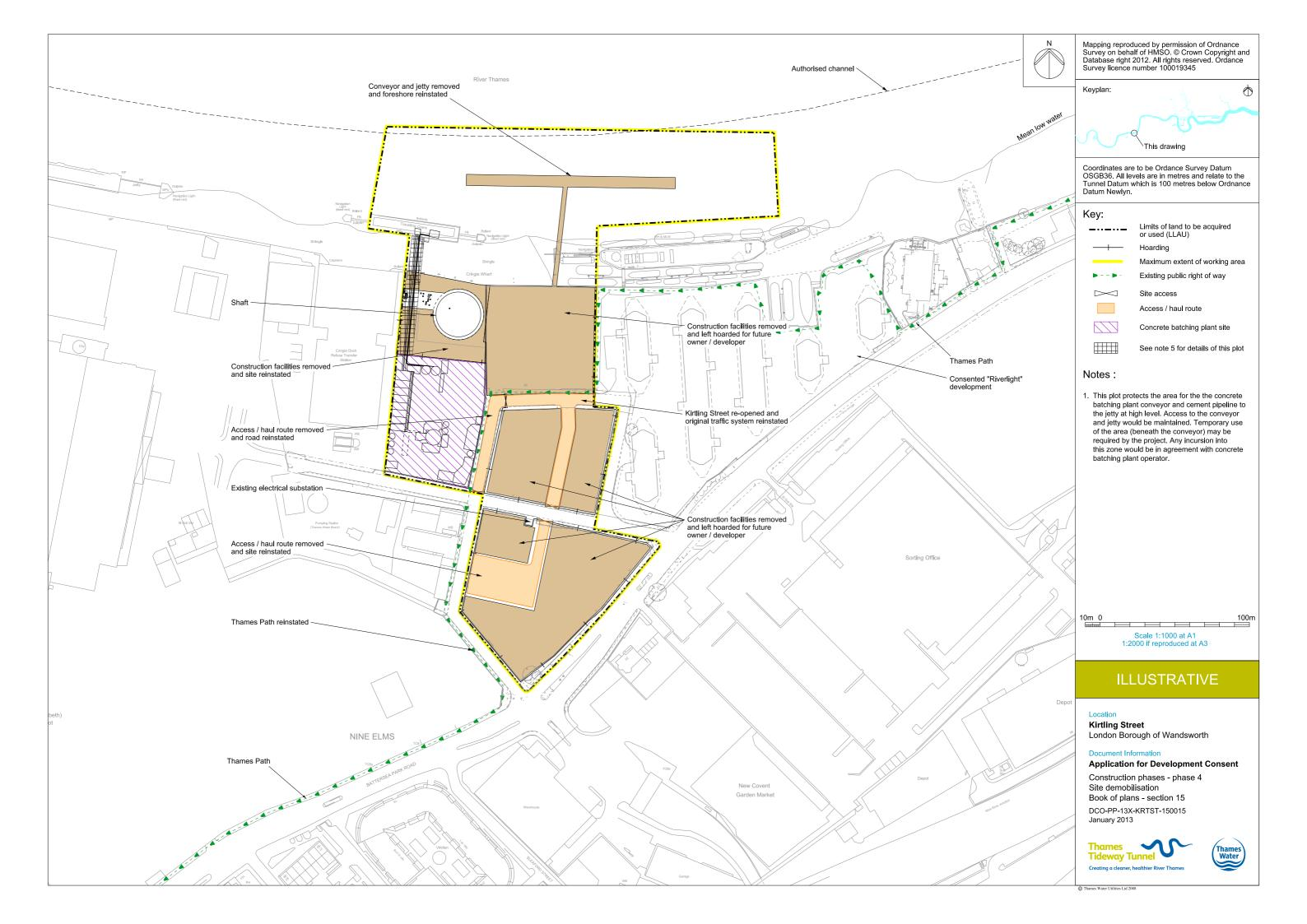


Thames Water Utilities Ltd 20



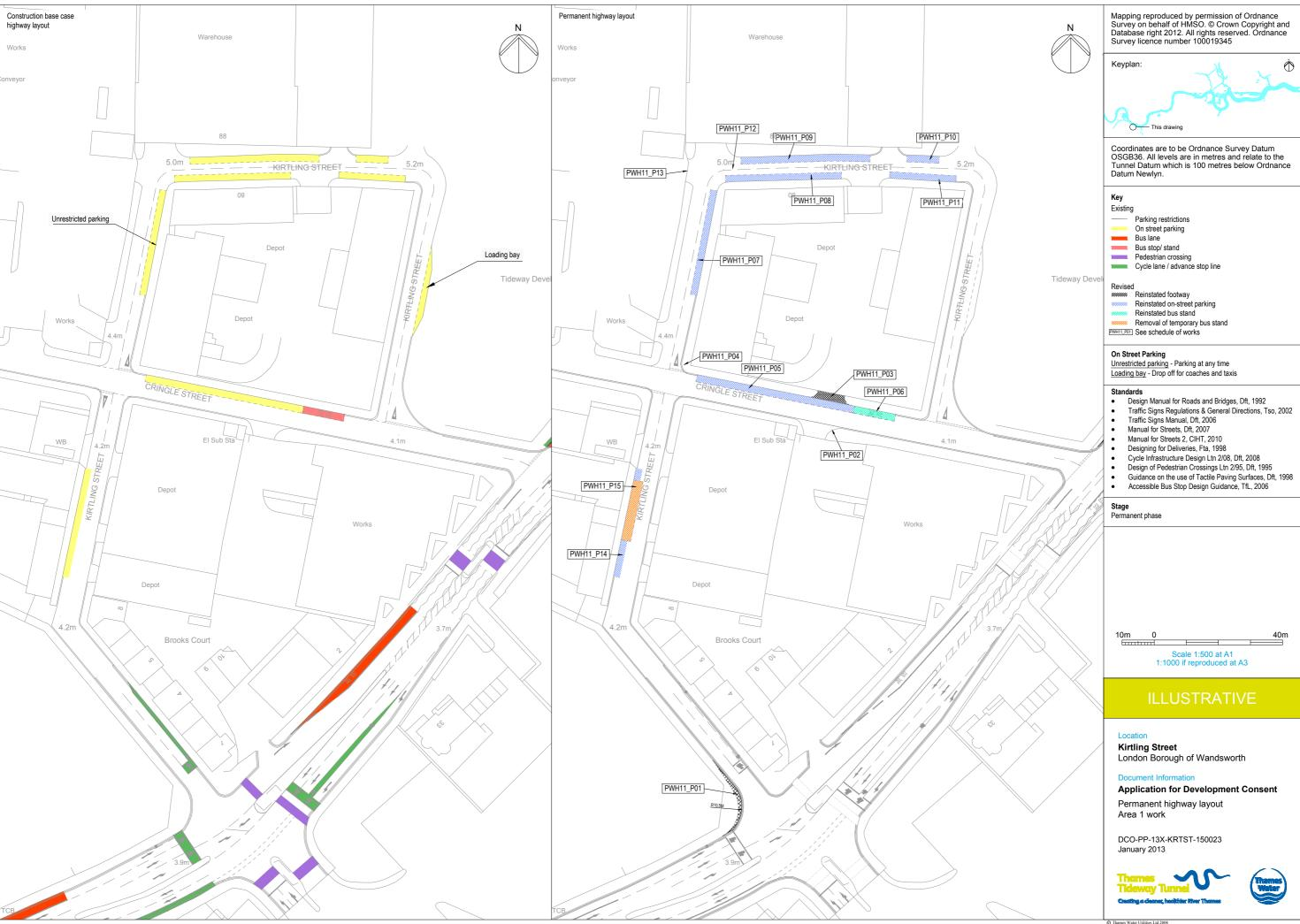























Copyright notice

Copyright © Thames Water Utilities Limited January 2013. All rights reserved.

Any plans, drawings, designs and materials (materials) submitted by Thames Water Utilities Limited (Thames Water) as part of this application for Development Consent to the Planning Inspectorate are protected by copyright. You may only use this material (including making copies of it) in order to (a) inspect those plans, drawings, designs and materials at a more convenient time or place; or (b) to facilitate the exercise of a right to participate in the pre-examination or examination stages of the application which is available under the Planning Act 2008 and related regulations. Use for any other purpose is prohibited and further copies must not be made without the prior written consent of Thames Water.

Thames Water Utilities Limited

Clearwater Court, Vastern Road, Reading RG1 8DB

The Thames Water logo and Thames Tideway Tunnel logo are © Thames Water Utilities Limited. All rights reserved.

