# **Thames Tideway Tunnel** Thames Water Utilities Limited

# **Application for Development Consent**

Application Reference Number: WWO10001

# **Book of Plans**


Doc Ref: **2.13** 

## **Cremorne Wharf Depot**

APFP Regulations 2009: Regulation **5(2)(k), (o)** 







# **Application for Development Consent: Book of Plans**

### **List of Volumes**

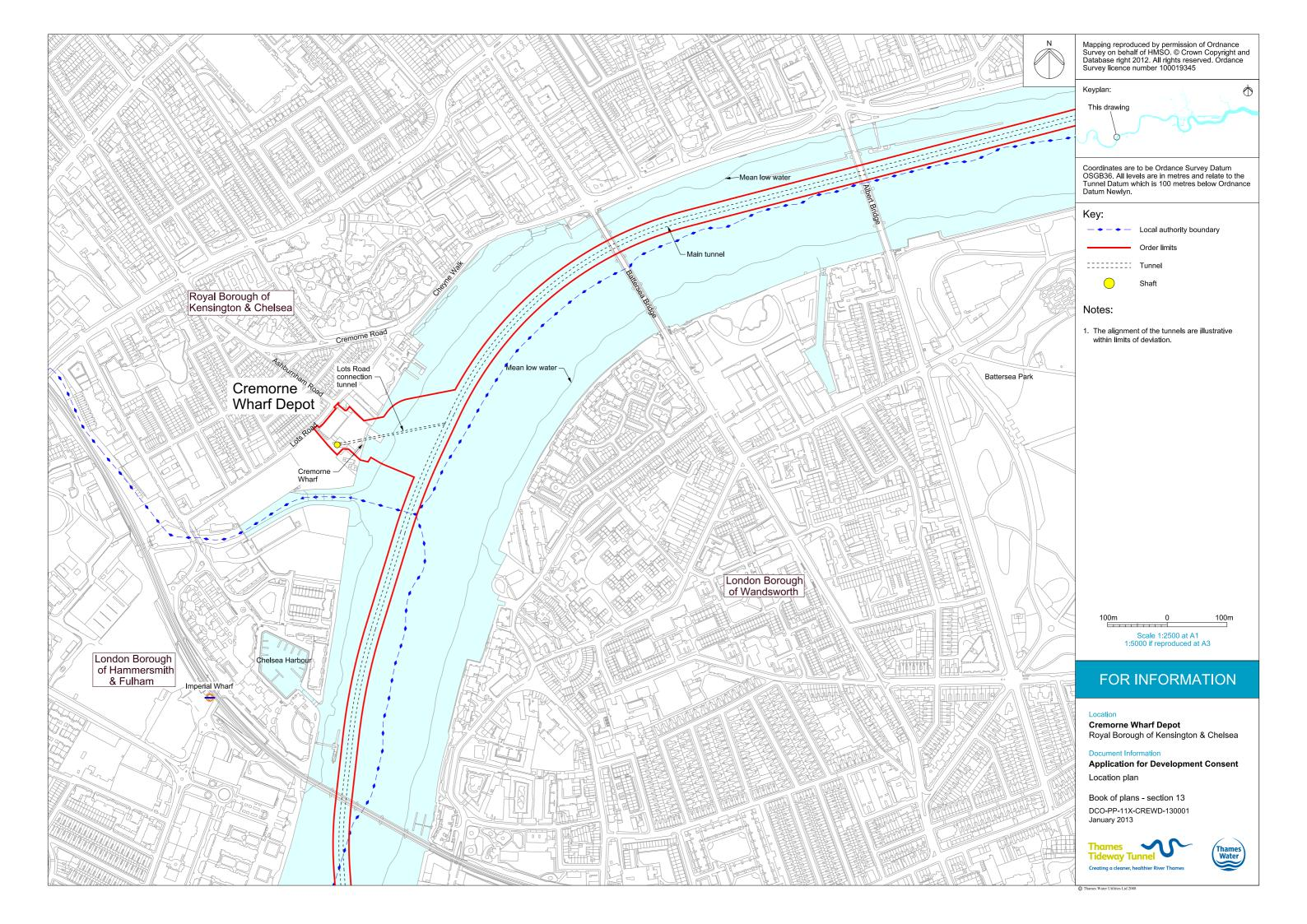
Box	Volume	Section	Location	Drawing type or site location
	1	1	Project-wide drawings	Works plan and sections
		2	Project-wide drawings	Land acquisition plans
		3	Project-wide drawings	Land plans
		4	Project-wide drawings	Crown and special category land plans
		5	Site drawings	Acton Storm Tanks
		6	Site drawings	Hammersmith Pumping Station
	2	7	Site drawings	Barn Elms
61		8	Site drawings	Putney Embankment Foreshore
		9	Site drawings	Carnwath Road Riverside
	3	10	Site drawings	Dormay Street
		11	Site drawings	King George's Park
		12	Site drawings	Falconbrook Pumping Station
		13	Site drawings	Cremorne Wharf Depot
		14	Site drawings	Chelsea Embankment Foreshore
		15	Site drawings	Kirtling Street
		16	Site drawings	Heathwall Pumping Station
	4	17	Site drawings	Albert Embankment Foreshore
		18	Site drawings	Victoria Embankment Foreshore
		19	Site drawings	Blackfriars Bridge Foreshore
		20	Site drawings	Shad Thames Pumping Station
62	5	21	Site drawings	Chambers Wharf
		22	Site drawings	Earl Pumping Station
		23	Site drawings	Deptford Church Street
		24	Site drawings	Greenwich Pumping Station
		25	Site drawings	King Edward Memorial Park Foreshore
	6	26	Site drawings	Bekesbourne Street
		27	Site drawings	Abbey Mils Pumping Station
		28	Site drawings	Beckton Sewage Treatment Works.
		29	Project-wide drawings	Ventilation columns

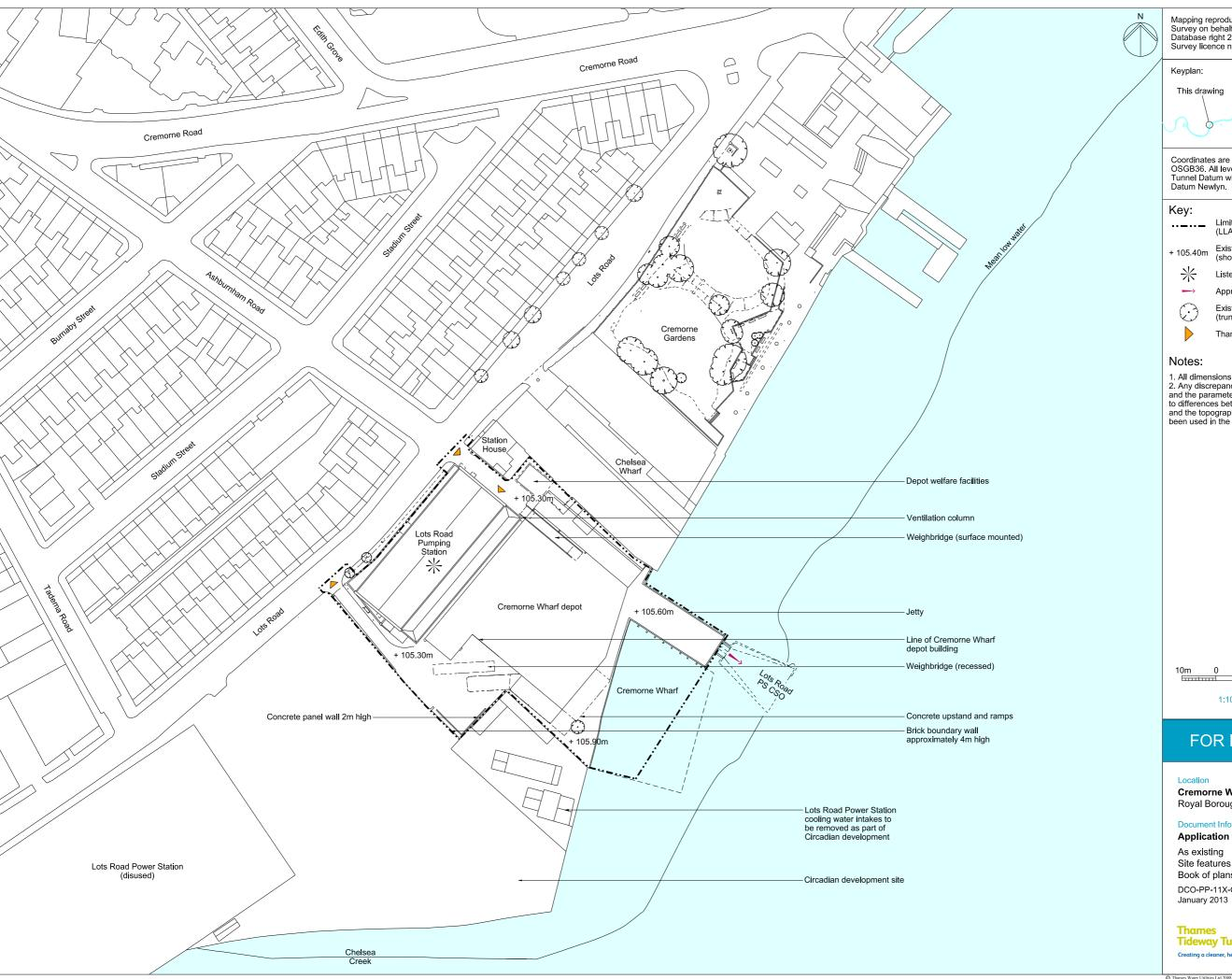
This volume is Volume 3

### Volume 3

Drawing Title	Sheet No.	Drawing number
Section 13: Cremorne Wharf Depot		
Location plan		DCO-PP-11X-CREWD-130001
As existing site features plan		DCO-PP-11X-CREWD-130002
Access plan		DCO-PP-11X-CREWD-130003
Demolition and site clearance		DCO-PP-11X-CREWD-130004
Site works parameter plan		DCO-PP-11X-CREWD-130005
Site works parameter key plan		DCO-PP-11X-CREWD-130006
Permanent works layout		DCO-PP-11X-CREWD-130007
Proposed site features plan		DCO-PP-11X-CREWD-130008
Section AA		DCO-PP-11X-CREWD-130009
As existing and proposed east (river) elevation		DCO-PP-11X-CREWD-130010
As existing and proposed west elevation		DCO-PP-11X-CREWD-130011
Listed structure interface - Lots Road Pumping Station		DCO-PP-11X-CREWD-130012
Construction phases - phase 1 Site setup, shaft construction & tunnelling		DCO-PP-11X-CREWD-130013
Construction phases - phase 2 Construction of other structures		DCO-PP-11X-CREWD-130014
Highway layout during construction*		DCO-PP-11X-CREWD-130018
Permanent highway layout*		DCO-PP-11X-CREWD-130019

<sup>\*</sup> Schedules of associated highway works are located in the *Transport Assessment* 





Mapping reproduced by permission of Ordnance Survey on behalf of HMSO. © Crown Copyright and Database right 2012. All rights reserved. Ordance Survey licence number 100019345

Keyplan:



Coordinates are to be Ordance Survey Datum OSGB36. All levels are in metres and relate to the Tunnel Datum which is 100 metres below Ordnance Datum Newlyn

Limits of land to be acquired or used (LLAU)

+ 105.40m Existing levels (shown in metres above tunnel datum)

Listed buildings/structures

Approximate position of CSO outlet

Existing trees within surveyed area

(trunk sizes vary)

Thames Water access

#### Notes:

 All dimensions and levels are approximate.
 Any discrepancy between the location of structures and the parameters marked on the drawings are due to differences between the Ordnance Survey base and the topographic survey base, both of which have been used in the preparation of this drawing.

Scale 1:500 at A1

#### FOR INFORMATION

1:1000 if reproduced at A3

#### **Cremorne Wharf Depot**

Royal Borough of Kensington & Chelsea

#### Document Information

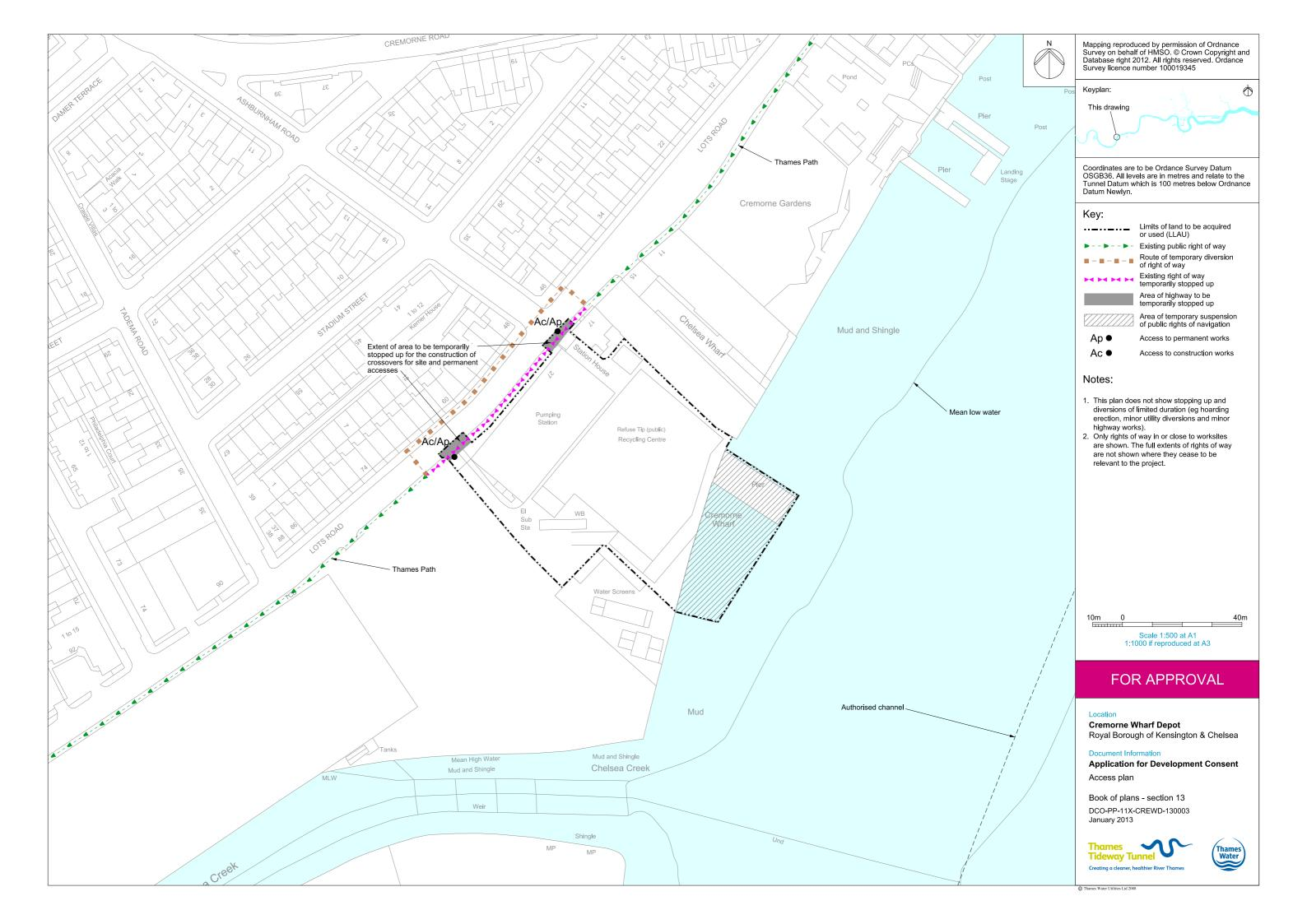
#### **Application for Development Consent**

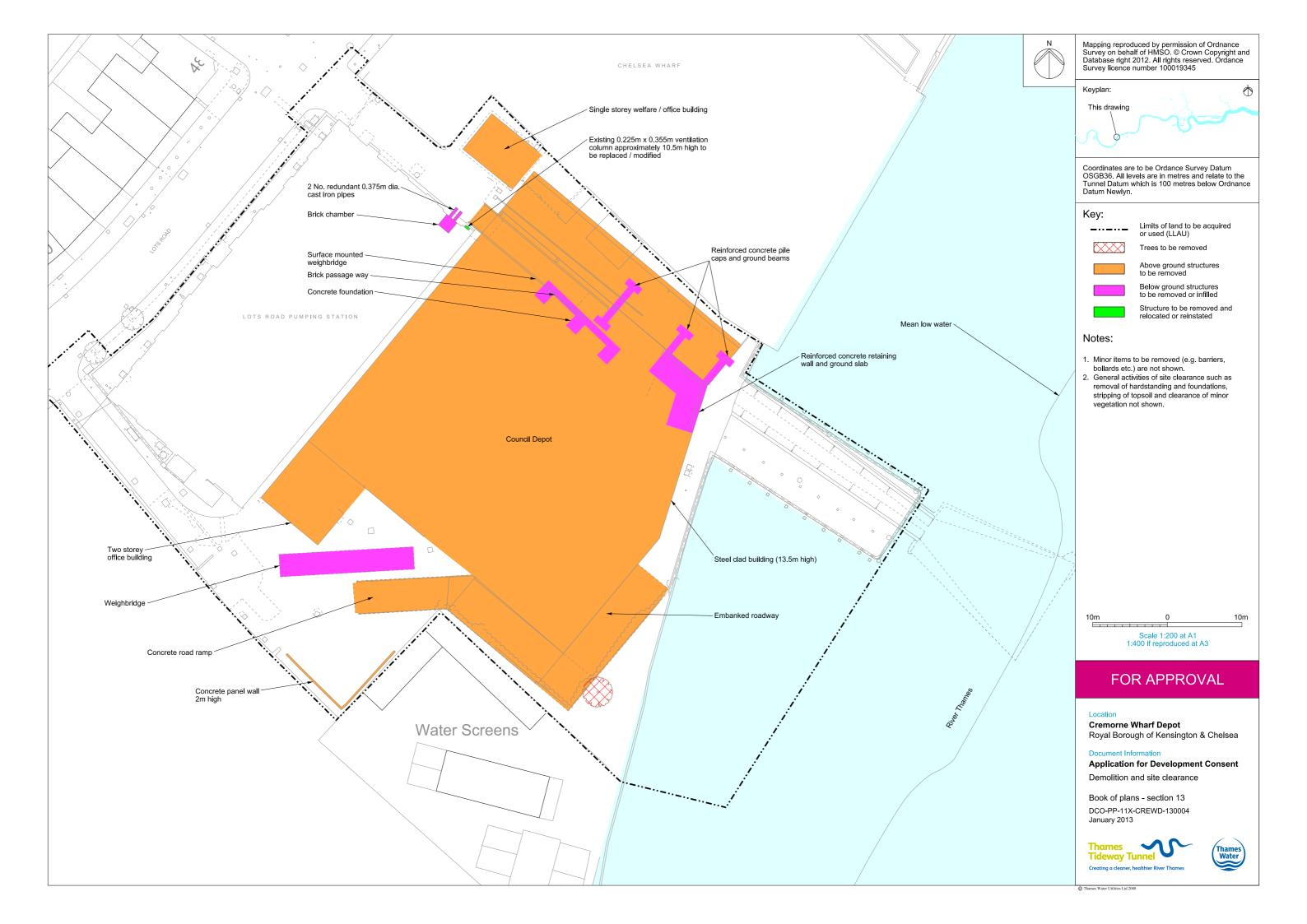
As existing Site features plan Book of plans - section 13 DCO-PP-11X-CREWD-130002

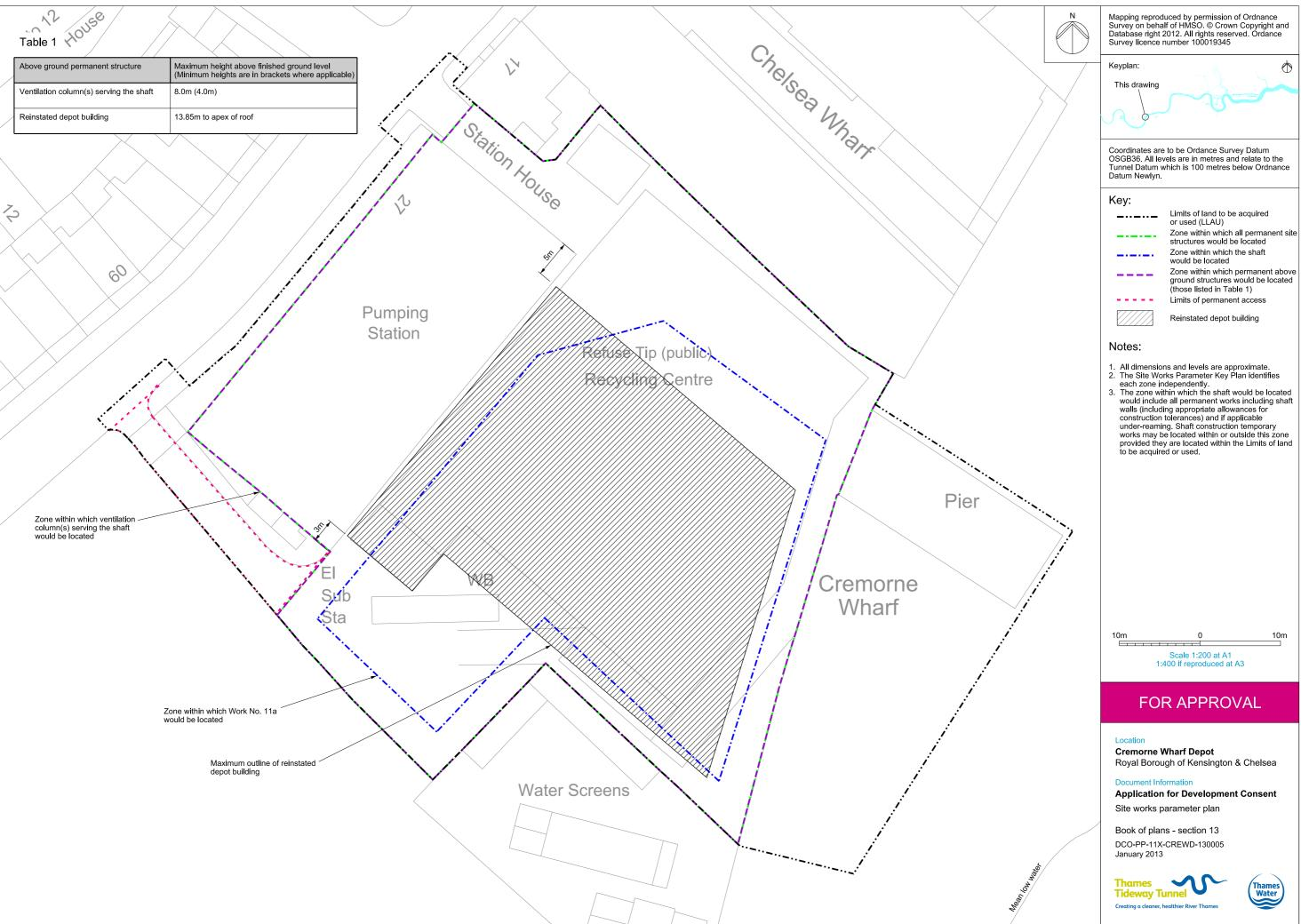


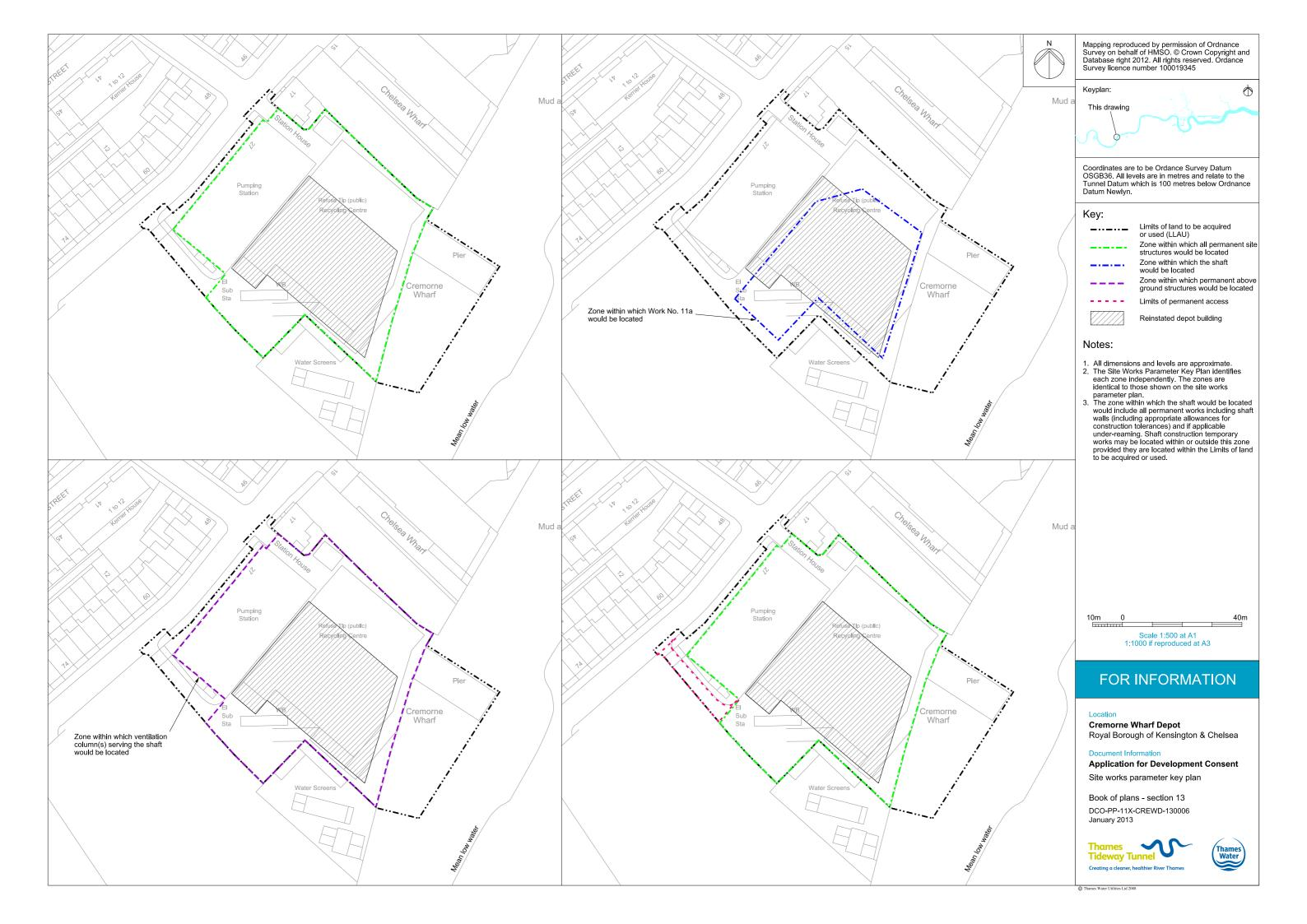


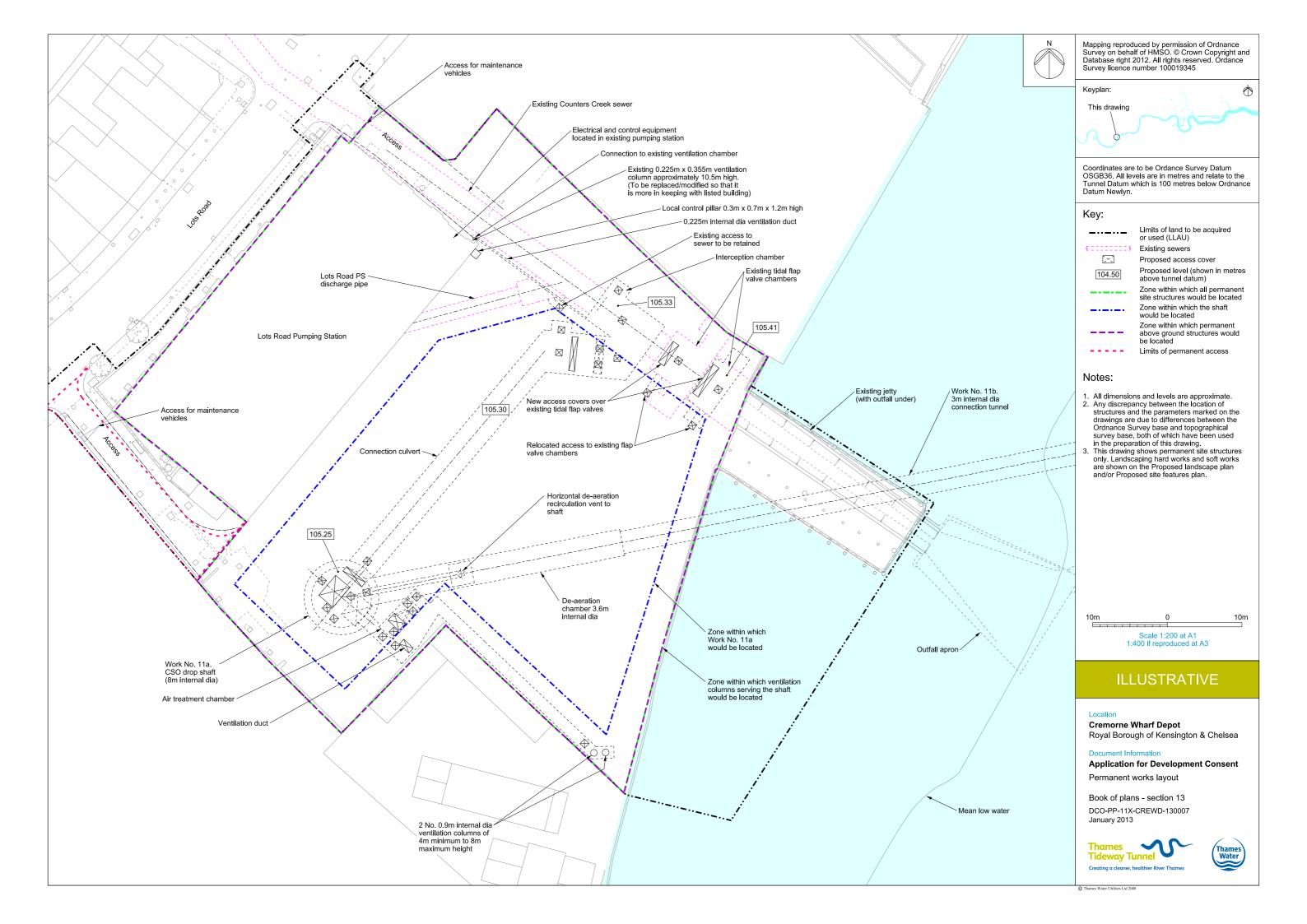
40m

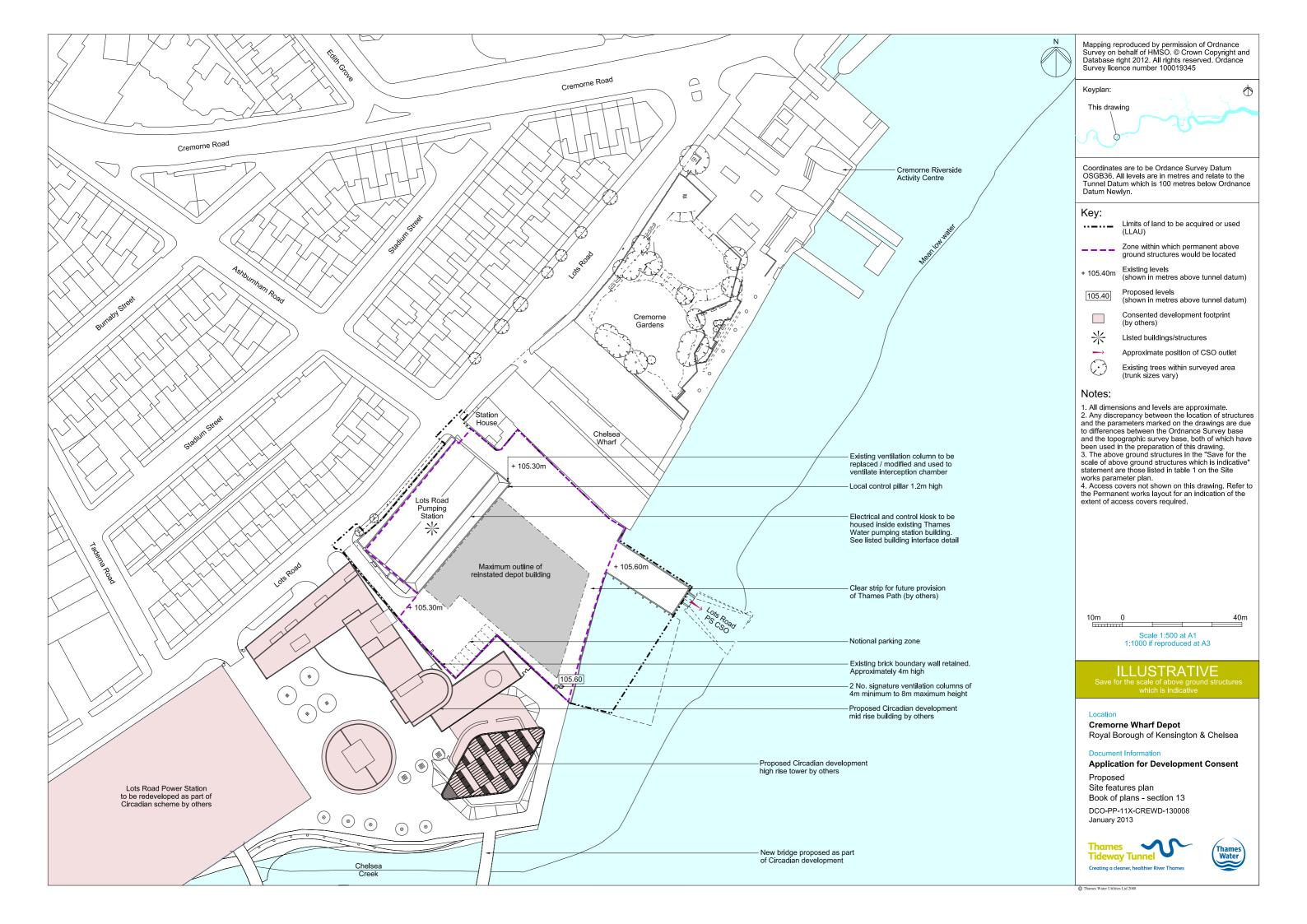


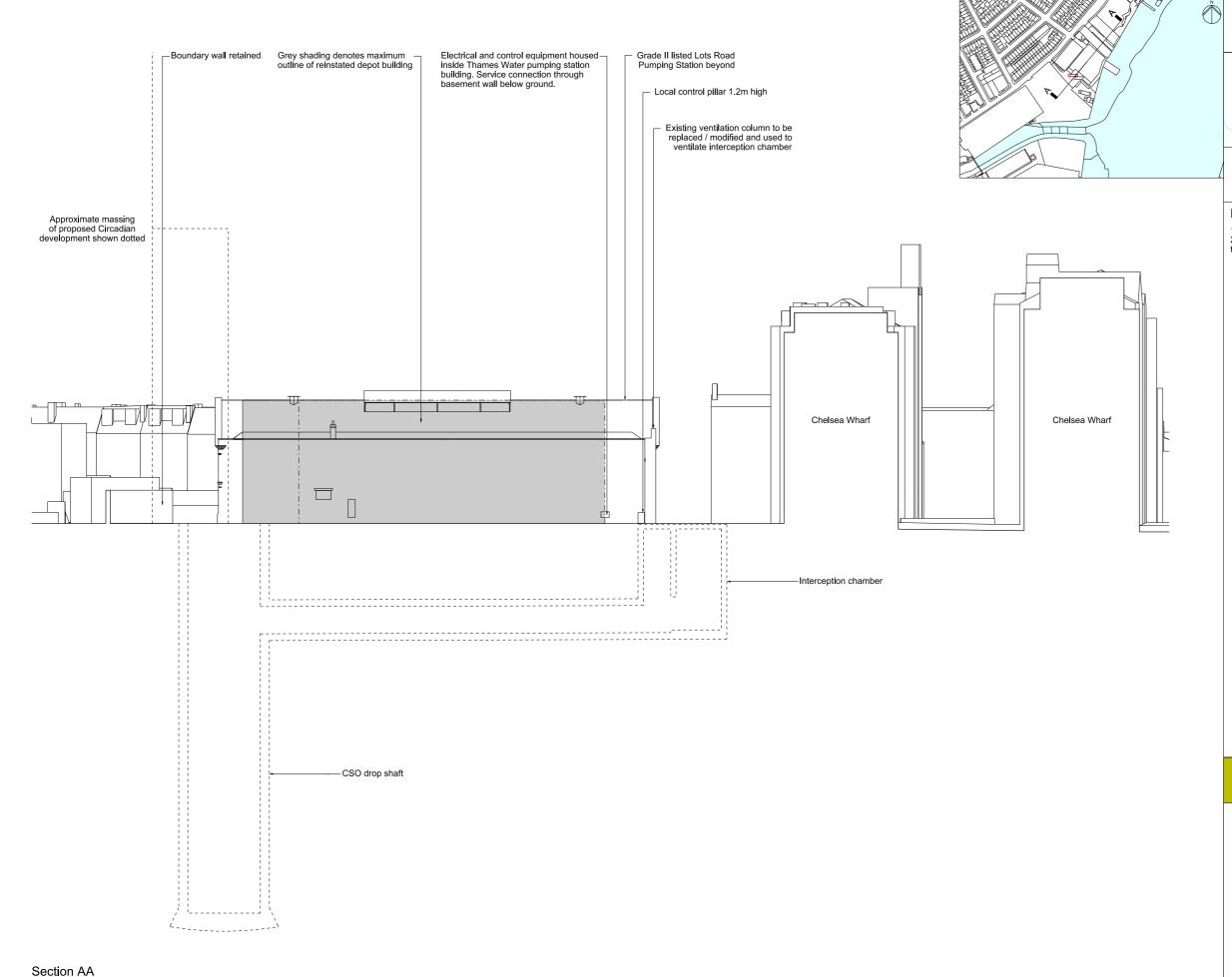












Mapping reproduced by permission of Ordnance Survey on behalf of HMSO. © Crown Copyright and Database right 2012. All rights reserved. Ordance Survey licence number 100019345

Keyplan:
This drawing

Coordinates are to be Ordance Survey Datum OSGB36. All levels are in metres and relate to the Tunnel Datum which is 100 metres below Ordnance Datum Newlyn.

#### Notes:

All dimensions and levels are approximate.
 The purpose of this section is to show the scale of the below ground infrastructure to be provided.

10m 0 10m Scale 1:200 at A1 1:400 if reproduced at A3

### **ILLUSTRATIVE**

#### Location

#### **Cremorne Wharf Depot**

Royal Borough of Kensington & Chelsea

#### Document Information

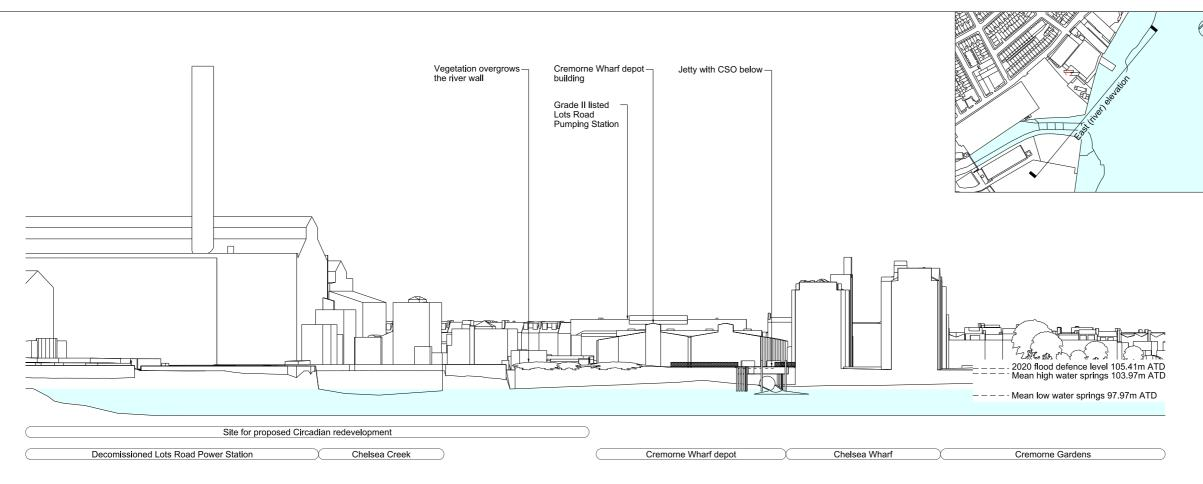
#### Application for Development Consent

Section AA

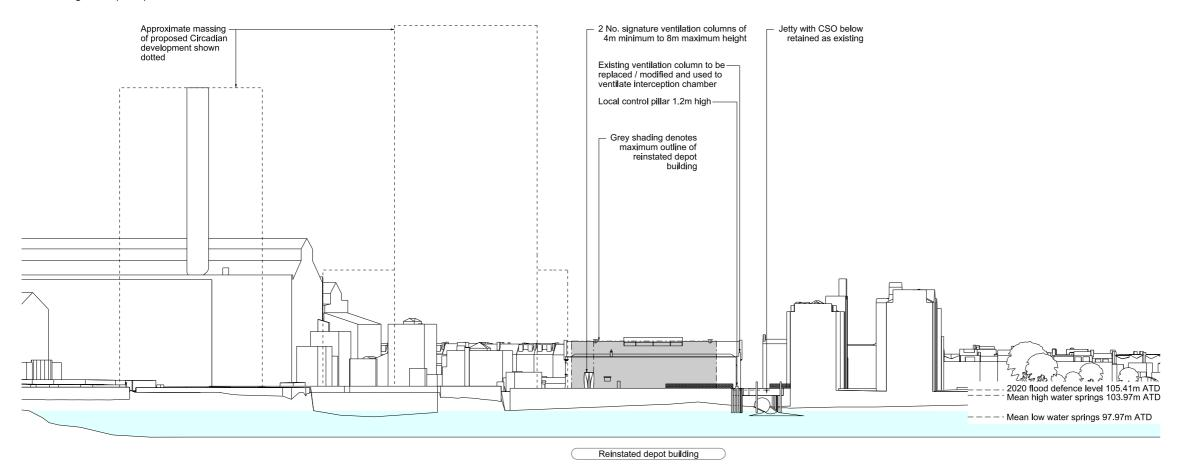
Book of plans - section 13 DCO-PP-11X-CREWD-130009 January 2013







#### As existing East (river) elevation



Proposed East (river) elevation

Mapping reproduced by permission of Ordnance Survey on behalf of HMSO. © Crown Copyright and Database right 2012. All rights reserved. Ordance Survey licence number 100019345

Keyplan:

This drawing

Coordinates are to be Ordance Survey Datum OSGB36. All levels are in metres and relate to the Tunnel Datum which is 100 metres below Ordnance Datum Newlyn.

#### Notes:

All dimensions and levels are approximate.



#### **ILLUSTRATIVE**

#### Locatio

#### **Cremorne Wharf Depot**

Royal Borough of Kensington & Chelsea

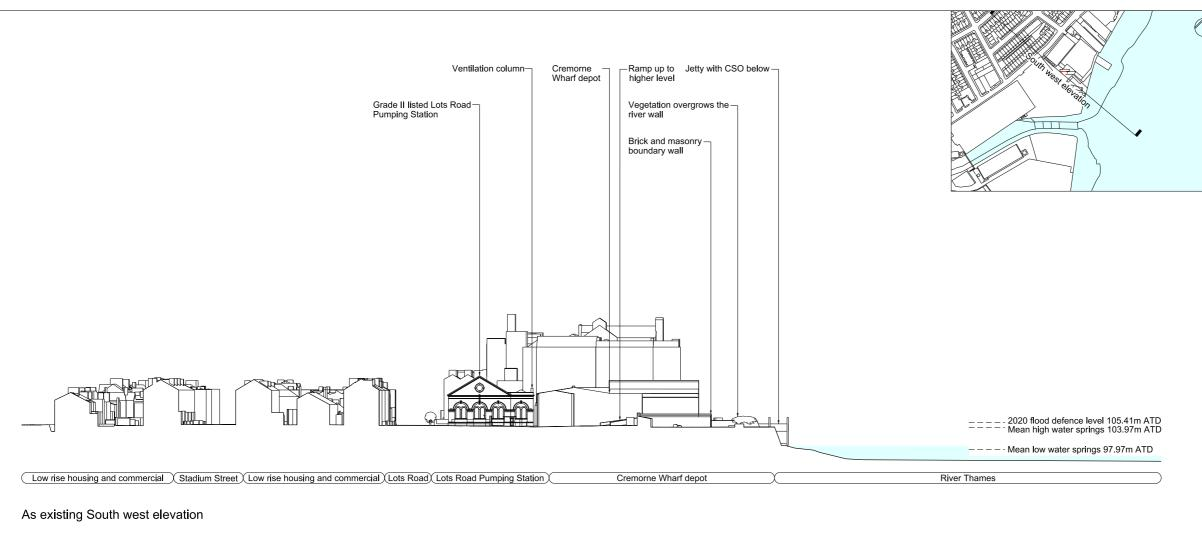
#### Document Information

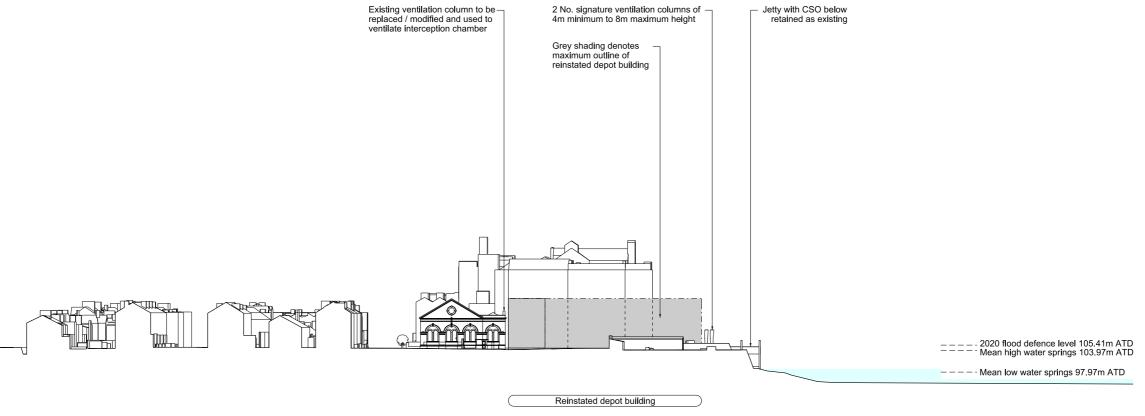
#### Application for Development Consent

As existing and proposed East (river) elevation Book of plans - section 13 DCO-PP-11X-CREWD-130010 January 2013









Proposed South west elevation

Mapping reproduced by permission of Ordnance Survey on behalf of HMSO. © Crown Copyright and Database right 2012. All rights reserved. Ordance Survey licence number 100019345

Keyplan:

Coordinates are to be Ordance Survey Datum OSGB36. All levels are in metres and relate to the Tunnel Datum which is 100 metres below Ordnance Datum Newlyn.

#### Notes:

1. All dimensions and levels are approximate.

10m 0 40m

Scale 1:500 at A1
1:1000 if reproduced at A3

#### **ILLUSTRATIVE**

#### Locatio

#### **Cremorne Wharf Depot**

Royal Borough of Kensington & Chelsea

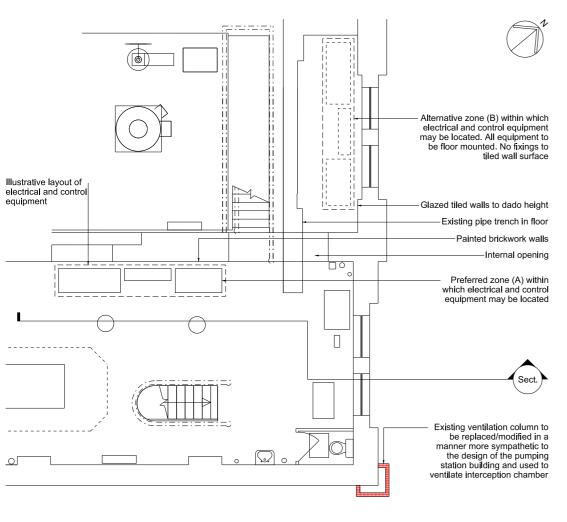
#### Document Information

#### Application for Development Consent

As existing and proposed South west elevation Book of plans - section 13 DCO-PP-11X-CREWD-130011 January 2013

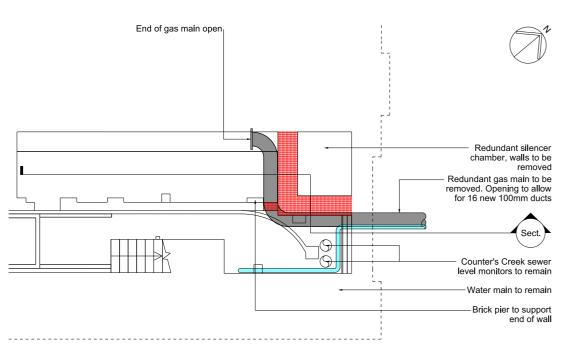






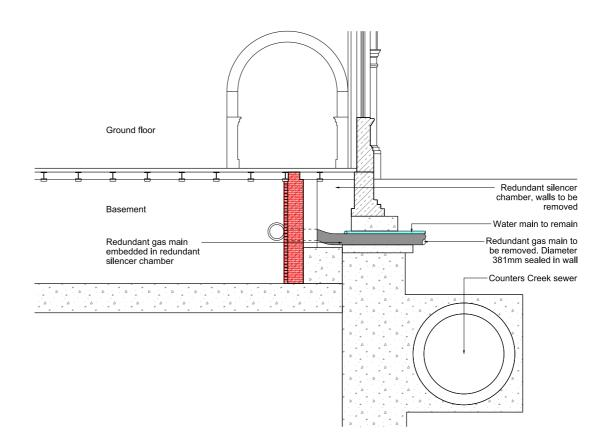
#### Intervention into pumping station (ground floor plan)

Scale 1:50



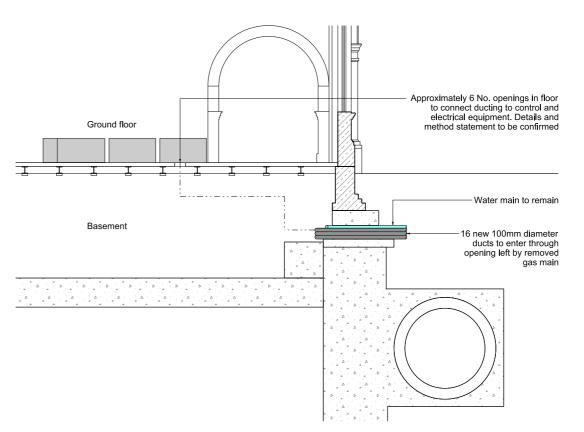
#### Intervention into pumping station (basement plan)

Scale 1:50



#### As existing detail section

Scale 1:50



#### Proposed detail section

Scale 1:50

Mapping reproduced by permission of Ordnance Survey on behalf of HMSO. © Crown Copyright and Database right 2012. All rights reserved. Ordance Survey licence number 100019345

Keyplan:
This drawing

Coordinates are to be Ordance Survey Datum OSGB36. All levels are in metres and relate to the Tunnel Datum which is 100 metres below Ordnance Datum Newlyn.

#### Key:



Maximum permanent extent of loss of listed buildings / structures

#### Notes:

All dimensions and levels are approximate.
 Drawing is based on as-constructed drawings and topographical survey and not on heritage survey.

1m 0 4n Scale 1:50 at A1 1:100 if reproduced at A3

#### FOR APPROVAL

#### Locat

#### Cremorne Wharf Depot

Royal Borough of Kensington & Chelsea

#### Document Information

#### Application for Development Consent

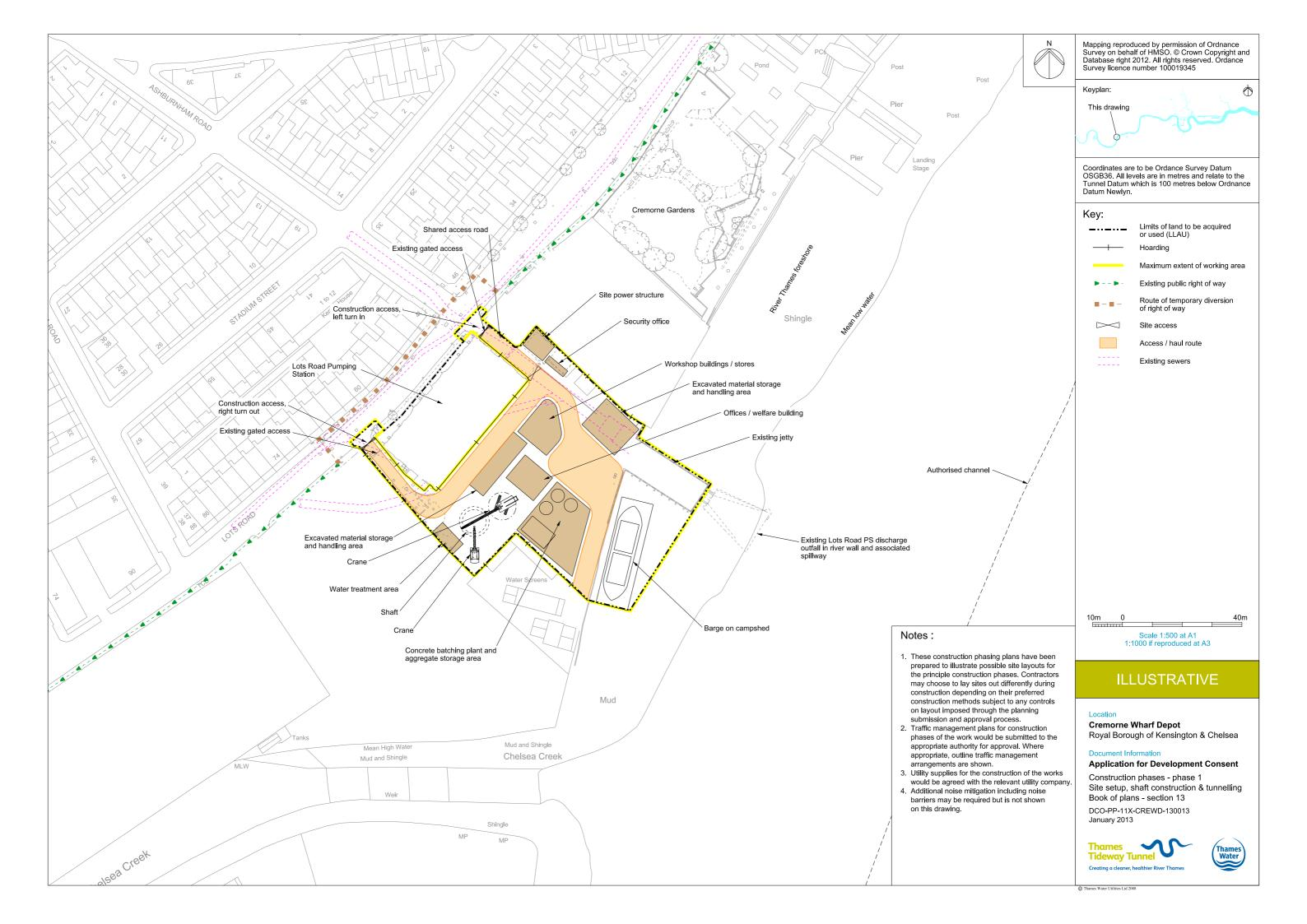
Listed structure interface -Lots road pumping station Book of plans - section 13 DCO-PP-11X-CREWD-130012

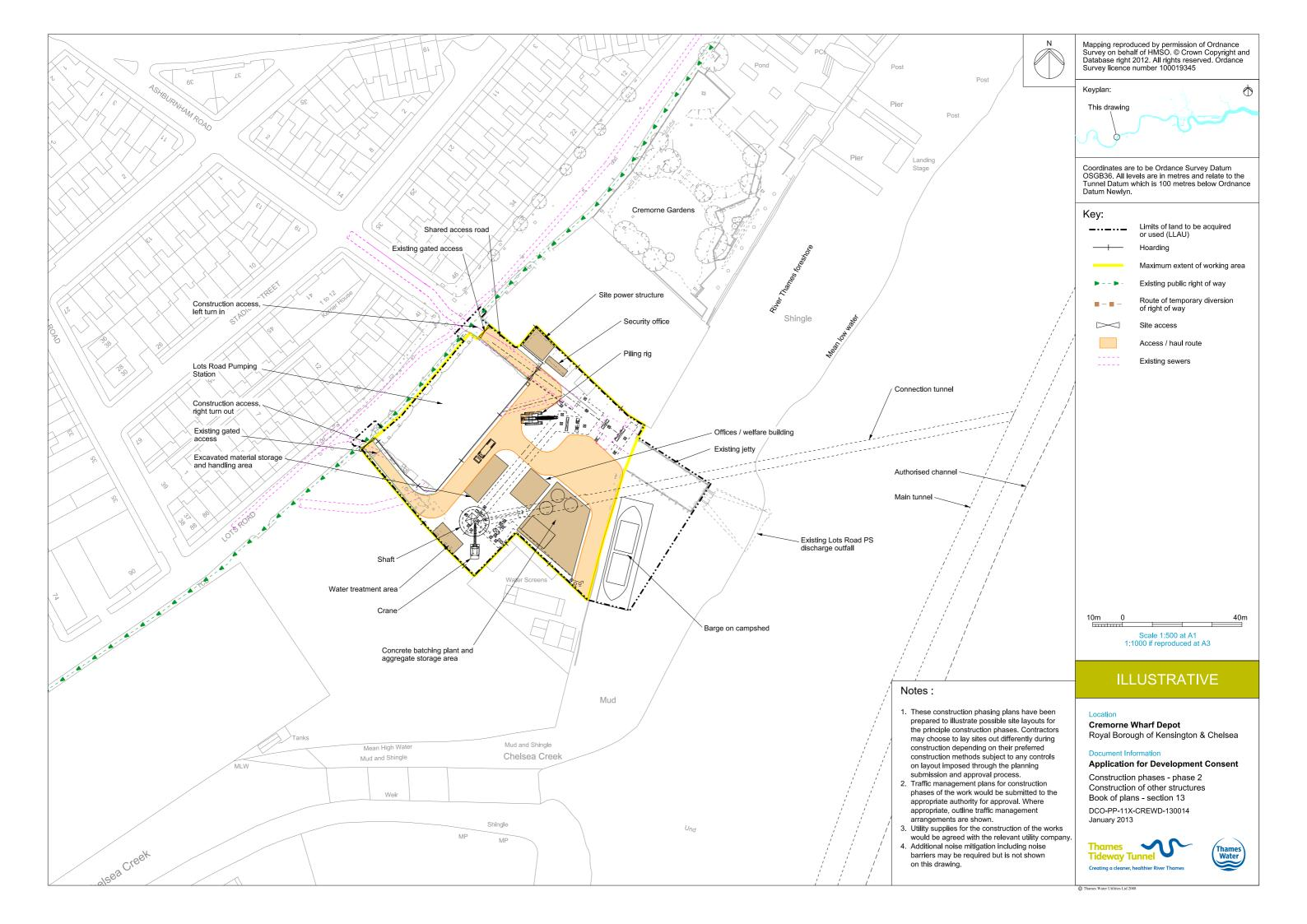
January 2013

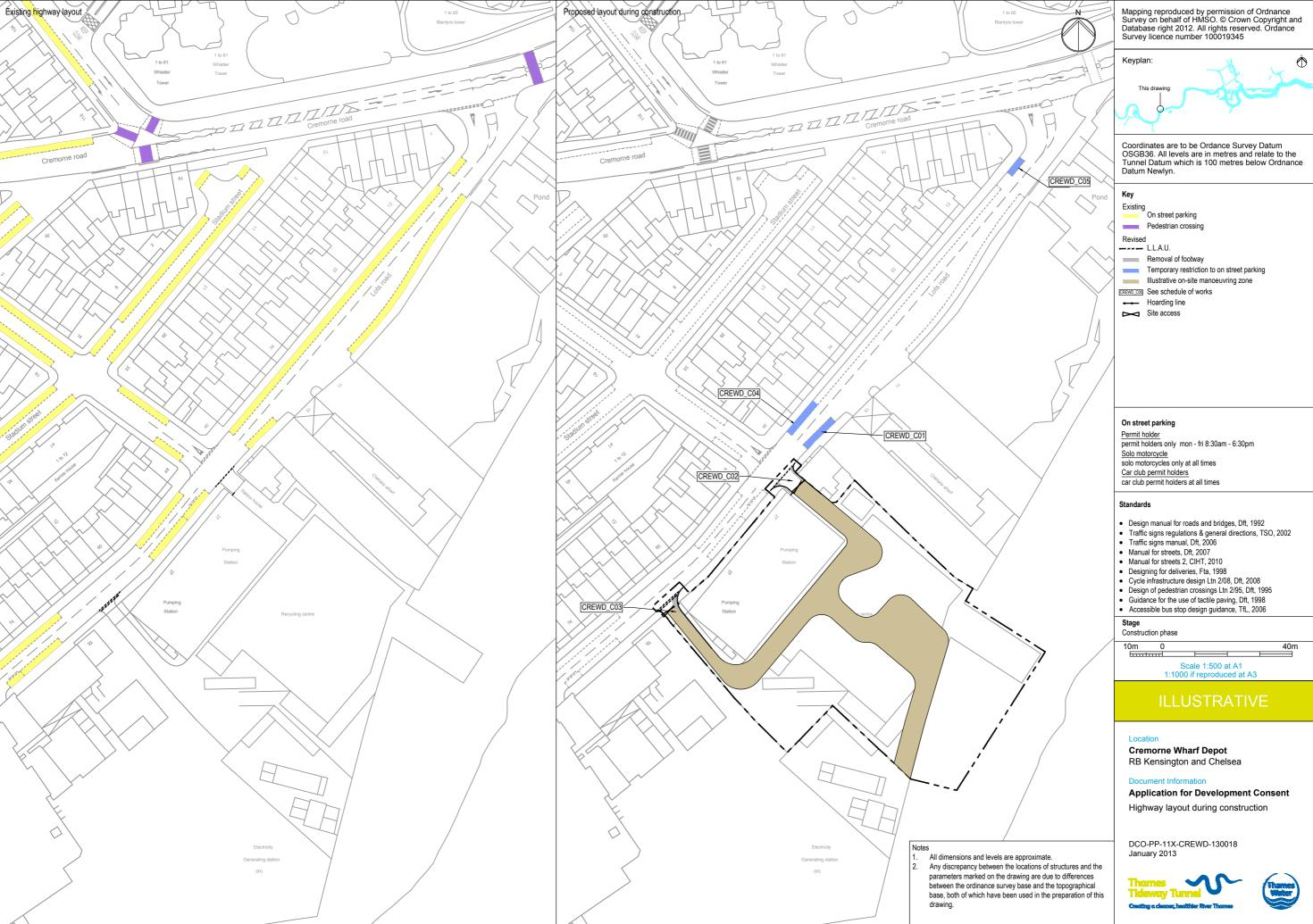
···

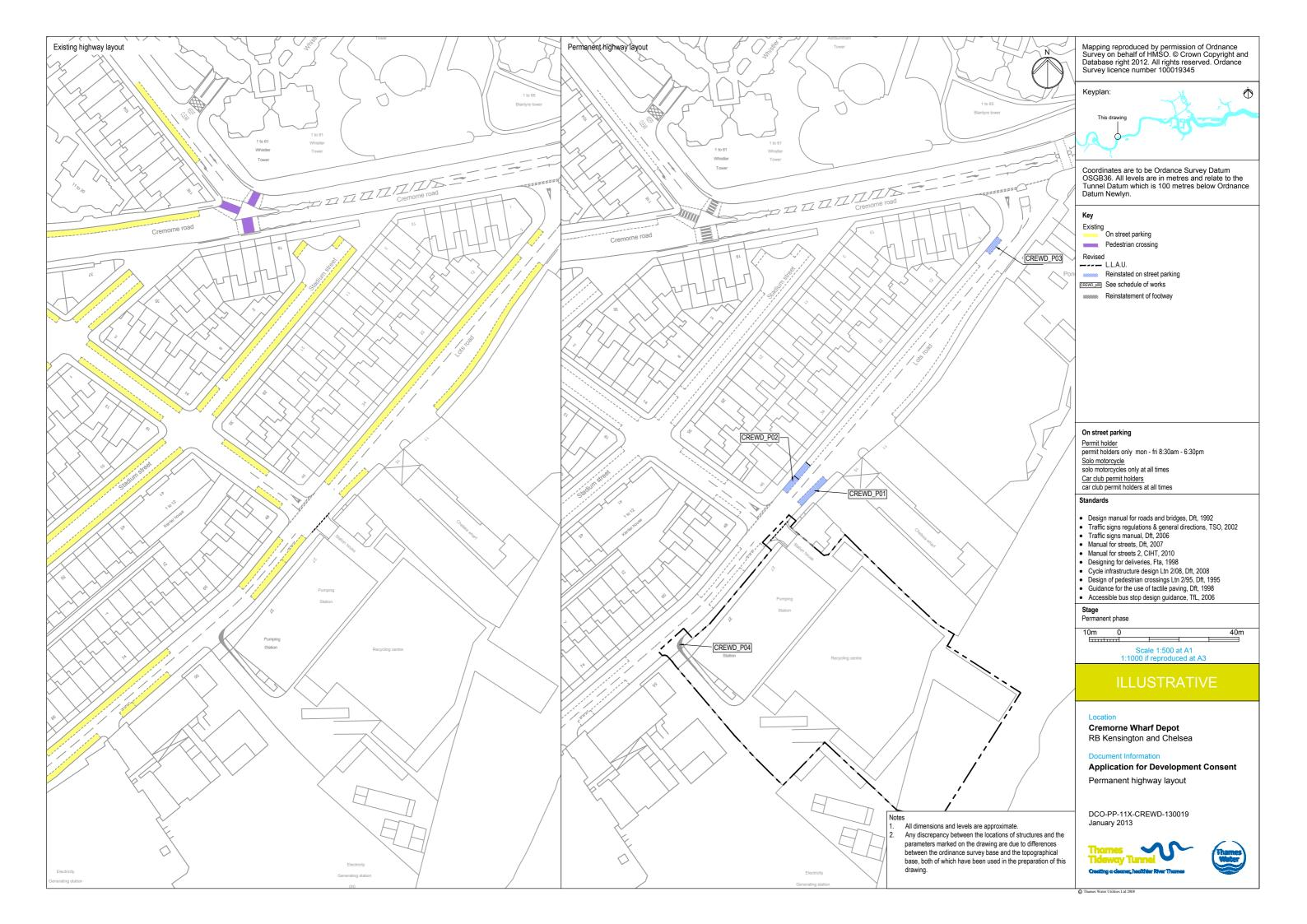















### Copyright notice

Copyright © Thames Water Utilities Limited January 2013. All rights reserved.

Any plans, drawings, designs and materials (materials) submitted by Thames Water Utilities Limited (Thames Water) as part of this application for Development Consent to the Planning Inspectorate are protected by copyright. You may only use this material (including making copies of it) in order to (a) inspect those plans, drawings, designs and materials at a more convenient time or place; or (b) to facilitate the exercise of a right to participate in the pre-examination or examination stages of the application which is available under the Planning Act 2008 and related regulations. Use for any other purpose is prohibited and further copies must not be made without the prior written consent of Thames Water.

#### Thames Water Utilities Limited

Clearwater Court, Vastern Road, Reading RG1 8DB

The Thames Water logo and Thames Tideway Tunnel logo are © Thames Water Utilities Limited. All rights reserved.

